APPENDIX E

Paleontological Resources Constraints Analysis



April 13, 2021

Caitlin Barns Senior Biologist Stantec E: caitlin.barns@stantec.com

RE: Paleontological Resources Constraints Analysis for the Prineville-to-Reno Fiber-Optic Interconnect Project, Lassen, Modoc, and Sierra Counties, California

1.0 INTRODUCTION

This memorandum report presents the results of the paleontological constraints analysis conducted by Paleo Solutions in support of portions of Zayo Group LLC's (Zayo) Prineville-to-Reno Fiber-Optic Interconnect Project (Project) located in California. Paleo Solutions was contracted by Stantec to conduct an analysis of existing paleontological data and to provide recommendations for mitigation based on the geological and paleontological data. This work was required by the California Department of Transportation (Caltrans) District 2 to meet their requirements as the lead agency under the California Environmental Quality Act (CEQA). All work was conducted in compliance with applicable federal, state, and local regulations and conforms to Caltrans guidelines and standards contained in the Caltrans Standard Environmental Reference (SER), Volume 1, Chapter 8 (Paleontology). Copies of this memorandum report will be submitted to Caltrans District 2, Zayo, and Stantec.

1.1 Purpose and Need

The purpose of the Project is to improve the quality of rural broadband in south-central Oregon, northeast California, and northwest Nevada, and to make affordable broadband internet services available to currently underserved communities in these areas. This Project will provide connectivity between the network hub in Prineville, and the communities of Bend and La Pine in Oregon; Alturas, Lakeview, and Susanville in California; and the greater Reno/Sparks metropolitan area in Nevada. These communities need increased redundancy and alternative bandwidth services to improve the poor reliability of current options.

To function as a truly redundant system, the fiber-optic interconnection facilities must not only provide expanded and alternative bandwidth in the case of an emergency or catastrophic event (e.g., landslides, windstorms), but must be located away from existing infrastructure to avoid vulnerability to the same outage threats to which the current corridors are subjected.

1.2 **Project Description**

The Project involves the installation of an underground fiber-optic network. Construction will primarily be performed using a combination of plowing and trenching. Horizontal directional drilling will be used to cross water bodies and roads, and where necessary, to avoid sensitive or protected biological or cultural resources. Alternatively, for some water or road crossing locations, the conduit may be affixed to the side or underside of bridges. The construction method used to install conduit will include a combination of plowing, trenching,

STANTEC CONSULTING SERVICES, INC. ZAYO PRINEVILLE-TO-RENO FIBER-OPTIC INTERCONNECT PROJECT PROJECT NO.: CA20LASSENMODOCSIERRASTA01R



boring, and bridge hanging. The Project construction sequence will include several construction "spreads" operating concurrently, each with its own team or teams of construction workers and equipment. The running line would be placed as far away from the roadway edge of pavement as practicable to minimize possible disturbance to highway operations. According to the construction plans, the maximum depth of excavation, with the exception of boring beneath water bodies, will be approximately 4 feet below the ground surface. While boring beneath roads will be approximately 4 feet below the ground surface (or the lowest point of the crossing) and boring beneath culverts will average between 2 to 3 feet below the water body bed (approximately 4 feet below the water's surface), boring beneath water bodies will average between 4 to 10 feet and up to 15 feet below the water body bed.

The Project alignment would consist of the running line, ancillary equipment, and construction areas as outlined below:

- Installation of approximately 193.9 miles of underground shielded fiber-optic telecommunications cable (running line) within four protective 3.2-centimeter-diameter (1.25-inch-diameter) high-density polyethylene (HDPE) standard dimension ratio 11 conduits.
- Installation of ancillary equipment, such as in-line amplifiers (ILAs), new buried fiberglass handholes and/or vaults, splice boxes, and line markers. The ILAs are currently planned to occupy properties in Herlong (0.78 acre), Spanish Springs (0.12 acre), and Alturas (0.25 acre), California. Each ILA will consist of a prefabricated concrete or steel regeneration hut erected on a concrete pad with a surrounding perimeter fence around the hut. The regeneration hut structures will be setback from the fence line, will be approximately 420 square feet (0.01 acre), and will be approximately 11 feet in height. There will be approximately 410 vaults, and they will be spaced roughly 2,500 linear feet apart along the running line and will be about 30 inches by 48 inches by 36 inches. The excavation dimensions for each vault will be 15 feet long by 3 feet wide (unspecified depth), although additional area may be needed. Splice vaults are small, rectangular metal enclosures that would be installed within the vaults or hand holes. Line markers, which will be installed every 152.4 meters (500 linear feet), are approximately 1.2 meters (4.0 feet) tall and made of flexible fiberglass. Electrical power will be supplied to the node locations by a commercial power company with a backup generator on site.
- Clean-up and site restoration following construction.

1.3 Project Location

The Project crosses several counties in California, including Lassen County, Modoc County, and Sierra County (Figure 1). The fiber-optic cable and conduit (running line) will be installed within the Caltrans right-of-way (ROW) parallel to US-395, except for an approximately 8.5-mile-long segment in Lassen County between the communities of Standish and Buntingville, where it will follow Standish Bunting Road (Lassen County Road A3) for 7.35 miles and Cummings Road for 1.15 miles before returning to the ROW parallel to US-395 (Appendix A).

The Caltrans ROW varies from approximately 80 feet to 400 feet wide but is typically 200 feet to 300 feet wide. The Lassen County ROW varies in width from approximately 50 feet to 80 feet. The running line will generally follow only one side of US-395 and the county roads for long distances; however, in select locations it could cross the pavement to avoid localized biological or cultural resources.

Most of the proposed installations associated with the Project will occur along US-395 and will require ROW encroachment permits from Caltrans. The Project also crosses lands owned or managed by the U.S. Bureau of Land Management (BLM), U.S. Forest Service (USFS), U.S. Fish and Wildlife Service, California State Lands Commission, and several tribal entities.



| Project Name | Zayo Prineville-to-Reno Telecom | | | | |
|----------------------------------------|--------------------------------------------------------------------------------------------------------------------------------------------------------------------------------------------------------------------------------------------------------------------------------------------------------------------------------------------------------------------------------------------------------------------------------------------------------------------------------------------------------------------------|-------------------------------------------------------------------------------------------------------------------------------|--------------------------------------------------------------------------------------------------------|--------------------------------------------------------------|--|
| Project Description | The Project involves the installation of an underground fiber-optic network. Construction will primarily be performed using a combination of plowing and trenching. Horizontal directional drilling will be used to cross water bodies and roads, and where necessary, to avoid sensitive or protected biological or cultural resources. Alternatively, for some water or road crossing locations, the conduit may be affixed to the side or underside of bridges. | | | | |
| Project Area | The Project crosses several counties in California, including Lassen County, Modoc County, and Sierra County. The fiber-optic cable and conduit (running line) will be installed within the Caltrans ROW parallel to US-395, except for an approximately 8.5-mile-long segment in Lassen County between the communities of Standish and Buntingville, where it will follow Standish Bunting Road (Lassen County Road A3) for 7.35 miles and Cummings Road for 1.15 miles before returning to the ROW parallel to US-395. | | | | |
| Linear Miles | Approximately 193 miles | | <u> </u> | | |
| Location (PLSS) | Quarter-Quarter | Section | Township | Range | |
| Topographic Map(s) | See Appendix C USGS Evans Canyon, Beckwourt Ridge, Standish, Litchfield, Shaffe Ravendale, Termo, McDonald Pe | er Mountain, Karlo, Five Sprin ak, Anderson Mountain, Made | gs, Snowstorm M eline, Likely, Tule | Iountain, Mountain, | |
| | Infernal Caverns, Little Juniper R Reservoir, Davis Creek, Sugar Hil | ll, and Willow Ranch 7.5' Tope | ographic Quadrat | ngles | |
| Geologic Map(s) | Geologic map of the Chico Quad Eagle Lake 30' x 60' Quadrangle 60' Quadrangle (Grose et al., 2014 (Grose et al., 2016); Geologic map | (Grose et al., 2014a); Geologic 4b); Geologic map of the Altu | map of the Susa ras 30' x 60' Qua | nville 30' x drangle | |
| | Geologic Unit and Map Symbol | Age | Paleontolog (**PFYC [] | ical Potential BLM, 2016]) | |
| | Artificial fill* | Recent | 2 (I | Low) | |
| | Alluvium (Q, Qa) | Holocene | 2 (I | ow | |
| | Colluvium (Qc) | Holocene | 2 (I | 10 w) | |
| | Alluvial fan (Qf) | TT 1 | | Low) | |
| | | Holocene | 2 (I | , | |
| | Terrace deposits (Qt) | Holocene | ``` | Low) | |
| | | | 2 (I | Low) Low) | |
| | Terrace deposits (Qt) | Holocene | 2 (I 2 (I | Low) Low) Low) | |
| Mapped Geologic Units(s) and Age(s) | Terrace deposits (Qt) Lake deposits (Ql) | Holocene Holocene | 2 (I 2 (I 2 (I | Low) Low) Low) Low) | |
| Mapped Geologic Units(s) and Age(s) | Terrace deposits (Qt) Lake deposits (Ql) Sand deposits (Qhs) Eolian, fluvial, and lacustrine | Holocene Holocene Holocene | 2 (I 2 (I 2 (I 2 (I 2 (I | Low) Low) Low) Low) Low) | |
| | Terrace deposits (Qt) Lake deposits (Ql) Sand deposits (Qhs) Eolian, fluvial, and lacustrine deposits (Qhe) | Holocene Holocene Holocene | 2 (I 2 (I 2 (I 2 (I 2 (I 2 (I | Low) Low) Low) Low) Low) Low) Low) | |
| | Terrace deposits (Qt) Lake deposits (Ql) Sand deposits (Qhs) Eolian, fluvial, and lacustrine deposits (Qhe) Dune sand (Qhds) | Holocene Holocene Holocene Holocene Holocene | 2 (I 2 (I 2 (I 2 (I 2 (I 2 (I 2 (I U (Un) | Low) Low) Low) Low) Low) Low) Low) Low) | |
| | Terrace deposits (Qt)Lake deposits (Ql)Sand deposits (Qhs)Eolian, fluvial, and lacustrine deposits (Qhe)Dune sand (Qhds)Alluvium (Qa) | Holocene Holocene Holocene Holocene Holocene | 2 (I 2 (I 2 (I 2 (I 2 (I 2 (I U (Un U (Un | Low) Low) Low) Low) Low) Low) Low) Low) | |
| | Terrace deposits (Qt)Lake deposits (Ql)Sand deposits (Qhs)Eolian, fluvial, and lacustrine deposits (Qhe)Dune sand (Qhds)Alluvium (Qa)Alluvial fan deposits (Qf)Delta deposits of the Susan | Holocene Holocene Holocene Holocene Holocene to Pleistocene Holocene to Pleistocene | 2 (I 2 (I 2 (I 2 (I 2 (I 2 (I 2 (I U (Uni U (Uni | Low) Low) Low) Low) Low) Low) Low) Low) | |
| | Terrace deposits (Qt)Lake deposits (Ql)Sand deposits (Qhs)Eolian, fluvial, and lacustrine deposits (Qhe)Dune sand (Qhds)Alluvium (Qa)Alluvial fan deposits (Qf)Delta deposits of the Susan River (Qd) | Holocene Holocene Holocene Holocene Holocene to Pleistocene Holocene to Pleistocene Holocene to Pleistocene | 2 (I 2 (I 2 (I 2 (I 2 (I 2 (I 2 (I U (Uni U (Uni U (Uni | Low) Low) Low) Low) Low) Low) Low) Low) | |
| | Terrace deposits (Qt)Lake deposits (Ql)Sand deposits (Qhs)Eolian, fluvial, and lacustrine deposits (Qhe)Dune sand (Qhds)Alluvial fan deposits (Qf)Delta deposits of the Susan River (Qd)Older lake deposits (Qol)Near-shore and deltaic deposits | Holocene Holocene Holocene Holocene Holocene to Pleistocene Holocene to Pleistocene Holocene to Pleistocene | 2 (I 2 (I 2 (I 2 (I 2 (I 2 (I 2 (I U (Uni U (Uni U (Uni U (Uni U (Uni | Low) Low) Low) Low) Low) Low) Low) Low) | |

Table 1. Zayo Prineville-to-Reno Telecom Project Summary

STANTEC CONSULTING SERVICES, INC. ZAYO PRINEVILLE-TO-RENO FIBER-OPTIC INTERCONNECT PROJECT PROJECT NO.: CA20LASSENMODOCSIERRASTA01R



| Older alluvium (Qoa) | Pleistocene | 3 (Moderate) |
|----------------------------------------------------------------|---------------------------|--------------------------|
| Older fan deposits (Qof) | Pleistocene | 3 (Moderate) |
| Near-shore deposits of Lake Lahontan (Qpl) | Pleistocene | 3 (Moderate) |
| Gravel deposits of Lake Lahontan (Qplg) | Pleistocene | 3 (Moderate) |
| Andesite and basalt of Northwest Madeline Volcano (Tmma) | Pleistocene | 1 (Very Low) |
| Andesite and basalt (Tlma) | Pleistocene | 1 (Very Low) |
| Basalt and andesite of Tule Mountain Volcano (Ttmb) | Pleistocene | 1 (Very Low) |
| Andesite and basalt from local volcanoes (Tsab), | Pleistocene | 1 (Very Low) |
| Nonmarine sedimentary rocks (Qos) | Pleistocene | 3 (Moderate) |
| Fan delta deposits of Long Creek (Qpfd) | Pleistocene | 3 (Moderate) |
| Nonmarine sedimentary rocks (Ps) | Pliocene | U (Unknown) |
| Olivine basalt of Viewland (Tvb) | Pliocene | 1 (Very Low) |
| Basalt and mafic andesite of Ducasse Reservoir (Tdrb) | Pliocene | 1 (Very Low) |
| Basalt, mafic andesite, and tuff of Spanish Springs (Tsbl) | Pliocene | 2 or 1 (Very Low or Low) |
| Tuff of Lava Rock Reservoir (Tlrt) | Pliocene | 2 or 1 (Very Low or Low) |
| Basalt of Spanish Springs (Tsbu) | Pliocene | 1 (Very Low) |
| Olivine basalt intrusives of Viewland (Tvbi) | Pliocene | 1 (Very Low) |
| Basalt of the Vya Group (Tvgb) | Pliocene to late Miocene | 1 (Very Low) |
| Devils Garden Basalt (Tdgb) | Pliocene to Miocene | 1 (Very Low) |
| Basalt and andesite volcanoes (Tb) | Pliocene to late Miocene | 1 (Very Low) |
| Alturas Formation (Ta) | Pliocene to Miocene | U (Unknown) |
| Alturas Formation, pyroclastic flow (Tabpf) | Early Pliocene to Miocene | 1 (Very Low) |
| Pyroclastic rocks of Sugar Hill (Tsht) | Late Miocene | 2 or 1 (Very Low or Low) |
| Mafic andesites flows of Viewland shield (Tvsa) | Miocene | 1 (Very Low) |
| Basalt of Franklin Creek (Tfcb) | Miocene | 1 (Very Low) |
| Basalt of Three Peaks West Volcano (Ttpw) | Miocene | 1 (Very Low) |
| Hypabyssal intrusions (Tovi) | Miocene | 1 (Very Low) |

STANTEC CONSULTING SERVICES, INC. ZAYO PRINEVILLE-TO-RENO FIBER-OPTIC INTERCONNECT PROJECT PROJECT NO.: CA20LASSENMODOCSIERRASTA01R



| | Basalt and andesite flows and | | |
|--------------------------------------------------------------------------|--------------------------------------------------------------------------------------------------------------------------------------------------------------------------------------------------------------------------------------------------------------------------------------------------------------------------------------------------------------------------------------------------------------------------------------------------------------------------------------------------------------------------------------------------------------------------------------------------------------|----------------------------------------------------------------------------------------------------------------------------------------------------------------------------------------------------------------------------------------------------------------------------------------------------------------------------------------------------------------------------------------------------------------------------------------------------------------------------------------------------------------|----------------------------------------------------------------------------------------------------------------------------------------------------------------------------------------------------------------------------------------------------------------------------------------------------------------------------------------------------------------------------------|
| | breccias (Ttab) | Miocene | 2 or 1 (Very Low or Low) |
| | Tuff of Rye Patch Canyon (Trpt) | Miocene | 2 or 1 (Very Low or Low) |
| | Mafic andesite of Shinn Mountain (Tsha) | Miocene | 1 (Very Low) |
| | Mafic andesite of Spanish Springs Peak (Tssa) | Miocene | 1 (Very Low) |
| | Andesite and mafic andesite flows (Tsl) | Miocene | 1 (Very Low) |
| | Latite domes of Litchfield (Tld) | Miocene | 1 (Very Low) |
| | Latitic to andesitic flow breccias and tuffs of Litchfield (Tlp) | Miocene | 2 or 1 (Very Low or Low) |
| | Volcanics of New Pine Creek, undifferentiated (Tpvu) | Miocene | 1 (Very Low) |
| | Andesitic flows and pyroclastics (Tfp) | Miocene | 1 (Very Low) |
| | Basaltic flows and pyroclastics of Three Peaks (Ttpf) | Miocene | 1 (Very Low) |
| | Rhyolite tuff and sedimentary rocks (Omv) | Miocene to Oligocene | U (Unknown) |
| | Tuff of Davis Creek (Tdct) | Oligocene | 2 or 1 (Very Low or Low) |
| | Mafic andesite flows of East Shaffer shield (Tesa) | Cenozoic | 1 (Very Low) |
| | Hornblende-biotite granodiorite (Kgd) | Cretaceous | 1 (Very Low) |
| | Granite and granodiorite (KJgr) | Mesozoic | 1 (Very Low) |
| Permits | No paleontological permits were | required for the work conducted | d. |
| Previously Documented Fossil Localities within the Project area | Reviews of literature and online of sediments similar to those that of | | |
| Recommendation(s) | Construction excavations which of potential (PFYC 3) should be more worker environmental training to paleontological resources to a les part-time vs. full-time) of monito paleontologist based on initial fiele excavations which disturb geolog should be initially monitored in of any resources that may be harbor encountered, full-time monitoring complete. Worker environmenta excavations impacting sedimenta: 2). No additional measures are re- plutonic rock units with very low potential (PFYC 2 to 1). A summ of the mile posts is provided in A | nitored by a professional paleor reduce potential adverse impact s than significant level. The time ring should be determined by th ld observations and excavation a ic units with unknown paleontol rder to inspect for the presence ed within. In the event that a hi g should occur until excavations l training of construction persor ry geologic units with low paleor commended for excavations im paleontological potential (PFYC mary of the recommended monit | ntologist in conjunction with ts on scientifically important ing and frequency (e.g., the professional activities. Additionally, logical potential (PFYC U) of sensitive sediments and tighly fossiliferous facies is within that facies are anel is recommended for ntological potential (PFYC pacting volcanic and C 1) or very low to low |



| Prior to construction, a Paleontological Mitigation Plan (PMP) should be prepared. It should |
|----------------------------------------------------------------------------------------------|
| provide detailed recommended monitoring locations; a description of a worker training |
| program; detailed procedures for monitoring, fossil recovery, laboratory analysis, and |
| museum curation; and notification procedures in the event of a fossil discovery by a |
| paleontological monitor or other project personnel. Any subsurface bones or potential |
| fossils that are unearthed during construction should be evaluated by a professional |
| paleontologist as described in the PMP. |

*Unit is not mapped, although satellite photos indicate that it covers the surface of the Project alignment. **PFYC = Potential Fossil Yield Classification



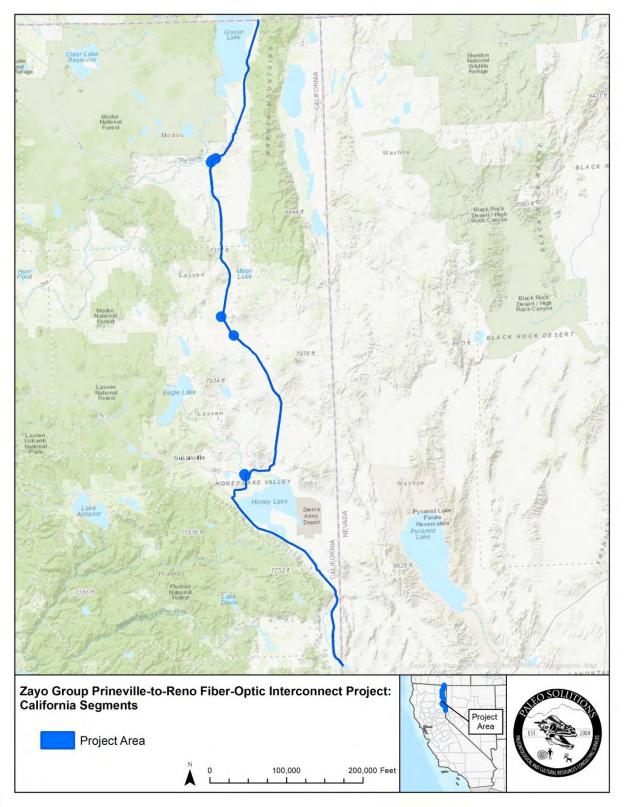


Figure 1. Project Location Map.



2.0 DEFINITION AND SIGNIFICANCE OF PALEONTOLOGICAL RESOURCES

As defined by Murphey and Daitch (2007): "Paleontology is a multidisciplinary science that combines elements of geology, biology, chemistry, and physics in an effort to understand the history of life on earth. Paleontological resources, or fossils, are the remains, imprints, or traces of once-living organisms preserved in rocks and sediments. These include mineralized, partially mineralized, or unmineralized bones and teeth, soft tissues, shells, wood, leaf impressions, footprints, burrows, and microscopic remains. Paleontological resources include not only fossils themselves, but also the associated rocks or organic matter and the physical characteristics of the fossils' associated sedimentary matrix.

The fossil record is the only evidence that life on earth has existed for more than 3.6 billion years. Fossils are considered non-renewable resources because the organisms they represent no longer exist. Thus, once destroyed, a fossil can never be replaced. Fossils are important scientific and educational resources because they are used to:

- Study the phylogenetic relationships amongst extinct organisms, as well as their relationships to modern groups;
- Elucidate the taphonomic, behavioral, temporal, and diagenetic pathways responsible for fossil preservation, including the biases inherent in the fossil record;
- Reconstruct ancient environments, climate change, and paleoecological relationships;
- Provide a measure of relative geologic dating that forms the basis for biochronology and biostratigraphy, and which is an independent and corroborating line of evidence for isotopic dating;
- Study the geographic distribution of organisms and tectonic movements of land masses and ocean basins through time;
- Study patterns and processes of evolution, extinction, and speciation; and
- Identify past and potential future human-caused effects to global environments and climates."

Fossils vary widely in their relative abundance and distribution and not all are regarded as significant. According to Caltrans SER, Volume 1, Chapter 8 (Paleontology), scientifically significant paleontological resources are:

"Sites or geologic deposits containing individual fossils or assemblages of fossils that are unique or unusual, diagnostically or stratigraphically important, and add to the existing body of knowledge in specific areas, stratigraphically, taxonomically, or regionally... Particularly important are fossils found in situ (undisturbed) in primary context (e.g., fossils that have not been subjected to disturbance subsequent to their burial and fossilization). As such, they aid in stratigraphic correlation, particularly those offering data for the interpretation of tectonic events, geomorphological evolution, paleoclimatology, the relationships between aquatic and terrestrial species, and evolution in general. Discovery of in situ fossil bearing deposits is rare for many species, especially vertebrates. Terrestrial vertebrate fossils are often assigned greater significance than other fossils because they are rarer than other types of fossils. This is primarily due to the fact that the best conditions for fossil preservation include little or no disturbance after death and quick burial in oxygen depleted, fine-grained, sediments. While these conditions often exist in marine settings, they are relatively rare in terrestrial settings (e.g., as a result of pyroclastic flows and flashflood events). This has ramifications on the amount of scientific study needed to adequately characterize an individual species and therefore affects how relative sensitivities are assigned to formations and rock units" (Caltrans, 2016).



Vertebrate fossils, whether preserved remains or track ways, are classified as significant by most state and federal agencies and professional groups (and are specifically protected under the California Public Resources Code). In some cases, fossils of plants or invertebrate animals are also considered significant and can provide important information about ancient local environments.

The full significance of fossil specimens or fossil assemblages cannot be accurately predicted before they are collected, and in many cases, before they are prepared in the laboratory and compared with previously collected fossils. Pre-construction assessment of significance associated with an area or formation must be made based on previous finds, characteristics of the sediments, and other methods that can be used to determine paleoenvironmental and taphonomic conditions.

3.0 LAWS, ORDINANCES, REGULATIONS, AND STANDARDS

This section of the report presents the federal, state, and local regulatory requirements pertaining to paleontological resources that will apply to this project.

3.1 Federal Regulatory Setting

If any federal funding is used to wholly or partially finance a project, it is sited on federal lands, involves a federal permit, and/or includes a perceived federal impact, federal laws and standards apply. The management and preservation of paleontological resources on public and federal lands are prescribed under various laws, regulations, and guidelines.

3.1.1 Antiquities Act of 1906

The Antiquities Act of 1906 (16 USC 431-433) states, in part:

That any person who shall appropriate, excavate, injure or destroy any historic or prehistoric ruin or monument, or any object of antiquity, situated on lands owned or controlled by the Government of the United States, without the permission of the Secretary of the Department of the Government having jurisdiction over the lands on which said antiquities are situated, shall upon conviction, be fined in a sum of not more than five hundred dollars or be imprisoned for a period of not more than ninety days, or shall suffer both fine and imprisonment, in the discretion of the court.

Although there is no specific mention of natural or paleontological resources in the Act itself, or in the Act's uniform rules and regulations (Title 43 Part 3, Code of Federal Regulations [43 CFR 3]), the term "objects of antiquity" has been interpreted to include fossils by the National Park Service (NPS), the BLM, the Forest Service (FS), and other federal agencies. Permits to collect fossils on lands administered by federal agencies are authorized under this Act. However, due to the large gray areas left open to interpretation due to the imprecision of the wording, agencies are hesitant to interpret this act as governing paleontological resources.

3.1.2 Federal Land Policy and Management Act (FLPMA) (43 USC 1701)

Federal law including the Federal Land Policy and Management Act (FLPMA) of 1976 (43 USC 1701) includes objectives such as the evaluation, management, protection and location of fossils on BLM-managed lands, defines fossils, and lays out penalties for the destruction of significant fossils. Also, NEPA requires the preservation of "historic, cultural, and natural aspects of our national heritage." Most recently, the Omnibus Public Lands Act refines NEPA and FLPMA guidelines and strictures, as well as outlines minimum punishments for removal or destruction of fossils from federal/public lands (see below).



3.1.3 Paleontological Resources Preservation Act (PRPA)

Paleontological Resources Preservation, Title VI, Subtitle D in the Omnibus Public Lands Act of 2009, Public Law 111-011 Purpose: The Secretary (Interior and Agriculture) shall manage and protect paleontological resources on federal land using scientific principles and expertise. With the passage of the PRPA, Congress officially recognizes the importance of paleontological resources on federal lands (US Department of the Interior, US Department of Agriculture) by declaring that fossils from federal lands are federal property that must be preserved and protected using scientific principles and expertise. The PRPA provides:

- Uniform definitions for "paleontological resources" and "casual collecting";
- Uniform minimum requirements for paleontological resource use permit issuance (terms, conditions, and qualifications of applicants);
- Uniform criminal and civil penalties for illegal sale and transport, and theft and vandalism of fossils from Federal lands; and
- Uniform requirements for curation of federal fossils in approved repositories.

3.1.4 Code of Federal Regulations, Title 43

Under the Title 43, Code of Federal Regulations, Section 8365.1-5, the collection of scientific and paleontological resources, including vertebrate fossils, on federal land is prohibited. The collection of a "reasonable amount" of common invertebrate or plant fossils for non-commercial purposes is permissible (43 CFR 8365.1-5 [United States Government Printing Office, 2014]).

3.2 State Regulations

3.2.1 California Environmental Quality Act (CEQA)

The procedures, types of activities, persons, and public agencies required to comply with CEQA are defined in the Guidelines for Implementation of CEQA (State CEQA Guidelines), as amended on March 18, 2010 (Title 14, Section 15000 et seq. of the California Code of Regulations) and further amended January 4, 2013 and December 28, 2018. One of the questions listed in the CEQA Environmental Checklist is: "Would the project directly or indirectly destroy a unique paleontological resource or site or unique geologic feature?" (State CEQA Guidelines Appendix G, Section VII, Part F).

3.2.2 State of California Public Resources Code

The State of California Public Resources Code (Chapter 1.7), Sections 5097 and 30244, includes additional state level requirements for the assessment and management of paleontological resources. These statutes require reasonable mitigation of adverse impacts to paleontological resources resulting from development on state lands, and define the excavation, destruction, or removal of paleontological "sites" or "features" from public lands without the express permission of the jurisdictional agency as a misdemeanor. As used in Section 5097, "state lands" refers to lands owned by, or under the jurisdiction of, the state or any state agency. "Public lands" is defined as lands owned by, or under the jurisdiction of, the state, or any city, county, district, authority, or public corporation, or any agency thereof.

3.3 Local Regulatory Setting

3.3.1 Lassen County (2000)

The Lassen County General Plan (2000) does not have any policies pertaining specifically to paleontological resources.



3.3.2 Modoc County

The Modoc County General Plan (2019) does not have any policies pertaining specifically to paleontological resources.

3.3.3 Sierra County

The Sierra County General Plan (2000) does not have any policies pertaining specifically to paleontological resources.

3.4 Professional Guidelines

3.4.1 Society of Vertebrate Paleontology guidelines

Guidelines have been established by the Society of Vertebrate Paleontology (SVP) for the identification, assessment, and mitigation of adverse impacts on nonrenewable paleontological resources (SVP, 2010) (see Appendix D). SVP (2010) outlines criteria for determining the paleontological potential of rock units (High, Undetermined, Low, No) and established assessment and mitigation procedures tailored to each potential. SVP (2010) defines significant paleontological resources as:

"Fossils and fossiliferous deposits here defined as consisting of identifiable vertebrate fossils, large or small, uncommon invertebrate, plant, and trace fossils, other data that provide taphonomic, taxonomic, phylogenetic, paleoecological, stratigraphic, and/or biochronologic information. Paleontological resources are considered to be older than recorded human history and/or older than middle Holocene (i.e., older than about 5,000 radiocarbon years)."

Excavations in rock units with high or undetermined potential should be monitored by qualified paleontological resource monitors and not construction workers, engineers, or other unqualified persons. SVP (2010) defines a qualified paleontologist as:

"A practicing scientist who is recognized in the paleontological community as a professional and can demonstrate familiarity and proficiency with paleontology in a stratigraphic context."

4.0 METHODS

The paleontological scope of work included an analysis of existing data consisting of a geologic map review and a review of literature and online databases. A pedestrian field survey of the Project area was not conducted. The goal of this report is to identify the paleontological potential of the Project area and make recommendations for the avoidance of adverse impacts on paleontological resources that may occur as a result of the proposed construction. Since the Project is partially sited on federal lands, paleontological sensitivity assignments were determined using the federal Potential Fossil Yield Classification (PFYC) system (BLM, 2016) and best practices in mitigation paleontology (Murphey et al., 2019). Joey Raum, B.S., completed the background research and authored this report. Courtney Richards, M.S., performed the technical review of this report. GIS maps were prepared by Barbara Webster, M.S. Courtney Richards, M.S., oversaw all aspects of the Project as the Paleontological Principal Investigator.

Copies of this report will be submitted to Caltrans District 2, Zayo, and Stantec. Paleo Solutions will retain an archival copy of all project information including maps and other data.



4.1 Analysis of Existing Data

Paleo Solutions reviewed geologic mapping of the Project area and quarter-mile buffer by T.L.T. Grose, G.J. Saucedo, and D.L. Wagner (2014a, 2014b); T.L.T. Grose, A.E. Egger, and M.D. O'Neal (2016, 2017); and G.J. Saucedo and D.L. Wagner (1992). Additionally, Paleo Solutions staff reviewed published and unpublished scientific papers and conducted paleontological records searches of online databases, including the University of California Museum of Paleontology (UCMP) database and the Paleobiology Database (PBDB). The online database searches included known fossil localities from Pleistocene- and Pliocene-age sedimentary deposits as well as Pliocene-age ash and tuff deposits within the counties of Lassen, Modoc, and Sierra, California. Specific searches were conducted for geologic units with formal names, such as the Alturas Formation. However, since geologic units that are unnamed or have informal names, such as Pliocene-age nonmarine sedimentary deposits (Ps), are not responsive to searches in the databases, general searches of sedimentary units of similar ages (e.g., Pleistocene and Pliocene) and lithologies were conducted.

4.2 Criteria for Evaluating Paleontological Sensitivity

The PFYC system was developed by the BLM (BLM, 2016). Because of its demonstrated usefulness as a resource management tool, the PFYC has been utilized for many years for projects across the country, regardless of land ownership. It is a predictive resource management tool that classifies geologic units on their likelihood to contain paleontological resources on a scale of 1 (very low potential) to 5 (very high potential). This system is intended to aid in predicting, assessing, and mitigating paleontological resources. The PFYC ranking system is summarized in Table 2.

| BLM PFYC Designation | Assignment Criteria Guidelines and Management Summary (PFYC System) |
|---------------------------|--------------------------------------------------------------------------------------------------------------------------|
| ~ | Geologic units are not likely to contain recognizable paleontological resources. |
| 1 – V I | Units are igneous or metamorphic, excluding air-fall and reworked volcanic ash units. |
| 1 = Very Low Potential | Units are Precambrian in age. |
| 1 Otentiai | Management concern is usually negligible, and impact mitigation is unnecessary except in rare or isolated circumstances. |
| | Geologic units are not likely to contain paleontological resources. |
| | Field surveys have verified that significant paleontological resources are not present |
| | or are very rare. |
| | Units are generally younger than 10,000 years before present. |
| 2 = Low Potential | Recent eolian deposits. |
| | Sediments exhibit significant physical and chemical changes (i.e., diagenetic |
| | alteration) that make fossil preservation unlikely. |
| | Management concern is generally low, and impact mitigation is usually unnecessary |
| | except in occasional or isolated circumstances. |
| | Sedimentary geologic units where fossil content varies in significance, abundance, |
| | and predictable occurrence. |
| | Marine in origin with sporadic known occurrences of paleontological resources. |
| | Paleontological resources may occur intermittently, but these occurrences are widely scattered |
| 3 = Moderate | The potential for authorized land use to impact a significant paleontological resource |
| Potential | is known to be low-to-moderate. |
| 1 Otentiai | Management concerns are moderate. Management options could include record |
| | searches, pre-disturbance surveys, monitoring, mitigation, or avoidance. |
| | Opportunities may exist for hobby collecting. Surface-disturbing activities may |
| | require sufficient assessment to determine whether significant paleontological |
| | resources occur in the area of a proposed action and whether the action could affect |
| | the paleontological resources. |

Table 2. Potential Fossil Yield Classification (BLM, 2016)

STANTEC CONSULTING SERVICES, INC. ZAYO PRINEVILLE-TO-RENO FIBER-OPTIC INTERCONNECT PROJECT PROJECT NO.: CA20LASSENMODOCSIERRASTA01R



| BLM PFYC | Assignment Criteria Cuidelines and Management Symmetry (BEVC System) |
|-----------------------|------------------------------------------------------------------------------------------|
| Designation | Assignment Criteria Guidelines and Management Summary (PFYC System) |
| | Geologic units that are known to contain a high occurrence of paleontological |
| | resources. |
| | Significant paleontological resources have been documented but may vary in |
| | occurrence and predictability. |
| | Surface-disturbing activities may adversely affect paleontological resources. |
| 4 = High Potential | Rare or uncommon fossils, including nonvertebrate (such as soft body preservation) |
| 4 – Tiigii I Otentiai | or unusual plant fossils, may be present. |
| | Illegal collecting activities may impact some areas. |
| | Management concern is moderate to high depending on the proposed action. A field |
| | survey by a qualified paleontologist is often needed to assess local conditions. On-site |
| | monitoring or spot-checking may be necessary during land disturbing activities. |
| | Avoidance of known paleontological resources may be necessary. |
| | Highly fossiliferous geologic units that consistently and predictably produce |
| | significant paleontological resources. |
| | Significant paleontological resources have been documented and occur consistently |
| | Paleontological resources are highly susceptible to adverse impacts from surface |
| 5 = Very High | disturbing activities. |
| Potential | Unit is frequently the focus of illegal collecting activities. |
| 1 Oteritiar | Management concern is high to very high. A field survey by a qualified |
| | paleontologist is almost always needed and on-site monitoring may be necessary |
| | during land use activities. Avoidance or resource preservation through controlled |
| | access, designation of areas of avoidance, or special management designations should |
| | be considered. |
| | Geologic units that cannot receive an informed PFYC assignment. |
| | Geological units may exhibit features or preservational conditions that suggest |
| | significant paleontological resources could be present, but little information about the |
| | actual paleontological resources of the unit or area is known. |
| | Geologic units represented on a map are based on lithologic character or basis of |
| | origin, but have not been studied in detail. |
| U = Unknown | Scientific literature does not exist or does not reveal the nature of paleontological |
| Potential | resources. |
| | Reports of paleontological resources are anecdotal or have not been verified. |
| | Area or geologic unit is poorly or under-studied. |
| | BLM staff has not yet been able to assess the nature of the geologic unit. |
| | Until a provisional assignment is made, geologic units with unknown potential have |
| | medium to high management concerns. Field surveys are normally necessary, |
| | especially prior to authorizing a ground-disturbing activity. |

5.0 ANALYSIS OF EXISTING DATA

The Project is located within the Basin and Range and Modoc Plateau Geomorphic Provinces. The Basin and Range Geomorphic Province is characterized by fault-bounded ranges, down-dropped basins, and interior fluvial and lacustrine drainage systems (Norris and Webb, 1990). The Modoc Plateau Geomorphic Province comprises widespread andesite and basalt flows and underlying silicic pyroclastic rocks and breccias (Grose et al., 2014b). The volcanic plateau has an elevation ranging between approximately 4,000 and 6,000 feet above sea level and is cut by numerous north-south trending faults (Norris and Webb, 1990).

5.1 Geologic Map and Literature Review

Geologic mapping by Grose et al. (2014a, 2014b, 2016, 2017) and Saucedo and Wagner (1992) indicates that the Project alignment is underlain by Holocene-age very young sedimentary deposits, Holocene- to



Pleistocene-age young sedimentary deposits, Pleistocene-age old sedimentary deposits, Pliocene-age very old sedimentary deposits, Pleistocene- to Oligocene-age volcanic rocks, and Miocene- and Mesozoic-age plutonic rocks (Appendix A).

5.1.1 Artificial Fill (Recent)

Artificial fill comprises recent deposits of previously disturbed sediments emplaced by construction operations and are found in areas where recent construction has taken place. Color is highly variable, and sediments are mottled in appearance. These sediments are not mapped within the Project area but are likely to be encountered within previously disturbed portions of the Project.

5.1.2 Very Young Sedimentary Deposits (Q, Qa, Qc, Qf, Qt, Ql, Qhs, Qhe, Qhds) (Holocene)

Very young sedimentary deposits are Holocene-age (less than 11,700 years old) and include surficial deposits consisting of variable compositions of clay, silt, sand, gravel, and larger clasts that were laid down in modern fluvial and lacustrine systems. Gravel is composed of igneous and metamorphic rocks that range from granule- to cobble-sized and which generally vary between subangular to subrounded depending on the source proximity. These surficial units are generally unconsolidated, undissected, and less topographically developed than older units. There are seven Holocene-age geologic units mapped within the Project alignment, including alluvium (Q, Qa), colluvium (Qc), alluvial fan (Qf), terrace deposits (Qt), lake deposits (Ql), sand deposits (Qhs), and eolian, fluvial, and lacustrine deposits (Qhe) (Grose et al., 2014a, 2014b, 2016, 2017; Saucedo and Wagner, 1992; Appendix A). Also mapped within the Project vicinity, within the quarter-mile buffer, is Holocene-age dune sand (Qhds) (Saucedo and Wagner, 1992; Appendix A).

5.1.3 Young Sedimentary Deposits (Qa, Qf, Qd, Qol, Qlmd, Qls, Qg) (Holocene to Pleistocene)

Young sedimentary deposits are Holocene- to Pleistocene-age (approximately 2.58 million years to less than 11,700 years old) and include surficial deposits consisting of variable compositions of clay, silt, sand, gravel, and larger clasts that were laid down in modern and ancient fluvial and lacustrine systems. Gravel is composed of igneous and metamorphic rocks that range from granule- to cobble-sized and which generally vary between subangular to subrounded depending on the source proximity. These sediments are generally unconsolidated to weakly consolidated and often dissected where elevated. They are moderately indurated, relatively elevated, and contrast the lower lying Holocene-age surficial sediments. There are six Holocene- to Pleistocene-age geologic units mapped within the Project alignment, including alluvium (Qa), alluvial fan deposits (Qf), delta deposits of the Susan River (Qd), older lake deposits (Qol), near-shore and deltaic deposits of Lake Madeline (Qlmd), and landslide deposits (Qls), the latter of which comprise displaced sections of land masses (Grose et al., 2014a, 2014b, 2016, 2017; Saucedo and Wagner, 1992; Appendix A). Also mapped within the Project vicinity, within the quarter-mile buffer, are Holocene- to Pleistocene-age colluvial gravel (Qg) (Grose et al., 2016; Appendix A).

5.1.4 Old Sedimentary Deposits (Qoa, Qof, Qpl, Qplg, Qos, Qpfd) (Pleistocene)

Old sedimentary deposits are Pleistocene-age (approximately 2.58 million years to 11,700 years old) and include deposits consisting of variable compositions of clay, silt, sand, gravel, and larger clasts that were laid down in ancient terrestrial and marine environments. Gravel is composed of igneous and metamorphic rocks that range from granule to cobble-sized and which generally vary between subangular to subrounded depending on the source proximity. These deposits are moderately to well indurated and are generally characterized by their low-moderate to moderate relief and dissected surfaces. They are relatively elevated and contrast the lower lying Holocene-age sedimentary deposits. There are six Pleistocene-age sedimentary geologic units mapped within the Project alignment, including older alluvium (Qoa), older fan deposits (Qof), near-shore deposits of Lake Lahontan (Qpl), gravel deposits of Lake Lahontan (Qplg), nonmarine



sedimentary rocks (Qos), and fan delta deposits of Long Creek (Qpfd) (Grose et al., 2014a, 2014b, 2016, 2017; Saucedo and Wagner, 1992; Appendix A).

5.1.5 Very Old Sedimentary Deposits (Ps) (Pliocene)

Very old sedimentary deposits are Pliocene-age (approximately 5.33 million years to 2.58 million years old) and include nonmarine sedimentary rocks (Ps) within the Project area. This unit comprises undifferentiated deposits of fluvial and lacustrine shale, sandstone, and ash (Saucedo and Wagner, 1992).

5.1.6 Volcanic Rocks (Tmma, Tlma, Ttmb, Tvb, Tdrb, Tsbl, Tlrt, Tvgb, Tdgb, Tb, Ta, Tabpf, Tsht, Tvsa, Ttpw, Ttab, Trpt, Tsha, Tssa, Tsl, Tfcb, Tdct, Tesa, Tsab, Tsbu, Tvbi, Tld, Tlp, Tpvu, Tfp, Ttpf, Omv) (Pleistocene to Oligocene)

Volcanic rocks are formed by the eruption and subsequent rapid cooling of molten rock (also known as lava) at the earth's surface. Within the Project alignment, there are three Pleistocene-age volcanic geologic units, including andesite and basalt of Northwest Madeline Volcano (Tmma), andesite and basalt (Tlma), and basalt and andesite of Tule Mountain Volcano (Ttmb); four Pliocene-age volcanic geologic units, including olivine basalt of Viewland (Tvb), basalt and mafic andesite of Ducasse Reservoir (Tdrb), basalt, mafic andesite, tuff of Spanish Springs (Tsbl), and tuff of Lava Rock Reservoir (Tlrt); five Pliocene- to Miocene-age volcanic geologic units, including basalt of the Vya Group (Tvgb), Devils Garden Basalt (Tdgb), basalt and andesite volcanoes (Tb), Alturas Formation (Ta), and Alturas Formation, pyroclastic flow (Tabpf); nine Miocene-age volcanic geologic units, including pyroclastic rocks of Sugar Hill (Tsht), mafic andesites flows of Viewland shield (Tvsa), basalt of Three Peaks West Volcano (Ttpw), basalt and andesite flows and breccias (Ttab), tuff of Rye Patch Canyon (Trpt), mafic andesite of Shinn Mountain (Tsha), mafic andesite of Spanish Springs Peak (Tssa), and esite and mafic andesite flows (Tsl), and basalt of Franklin Creek (Tfcb); one Oligocene-age volcanic geologic unit, including tuff of Davis Creek (Tdct); and Cenozoic-age mafic andesite flows of East Shaffer shield (Tesa) (Grose et al., 2014a, 2014b, 2016, 2017; Saucedo and Wagner, 1992; Appendix A). Also mapped within the Project vicinity, within the quarter-mile buffer, are Pleistocene-age and esite and basalt from local volcanoes (Tsab), Pliocene-age basalt of Spanish Springs (Tsbu), Pliocene-age olivine basalt intrusives of Viewland (Tvbi), Miocene-age latite domes of Litchfield (Tld), Miocene-age latitic to andesitic flow breccias and tuffs of Litchfield (Tlp), Miocene-age volcanics of New Pine Creek, undifferentiated (Tpvu), Miocene-age andesitic flows and pyroclastics (Tfp), Miocene-age basaltic flows and pyroclastics of Three Peaks (Ttpf), and Oligocene- to Miocene-age rhyolite tuff and sedimentary rocks (Omv) (Grose et al., 2014a, 2014b, 2016, 2017; Saucedo and Wagner, 1992; Appendix A).

5.1.7 Plutonic Rocks (Tovi, Kgd, KJgr) (Miocene and Mesozoic)

Igneous rocks are crystalline or non-crystalline rocks that form through the cooling and subsequent solidification of lava (volcanic) or magma (plutonic). Intrusive (plutonic) igneous rocks form below the earth's surface. Magma is formed by the partial melting of pre-existing plutonic rocks in the earth's crust or mantle due to increases in temperature, changes in pressure, or changes in geochemical composition. Three plutonic geologic units are mapped within the Project alignment, including Miocene-age hypabyssal intrusions (Tovi), Cretaceous-age hornblende-biotite granodiorite (Kgd), and Mesozoic-age granite and granodiorite (KJgr) (Grose et al., 2014b, 2017; Saucedo and Wagner, 1992; Appendix A).

5.2 Paleontological Resources

5.2.1 Artificial Fill (Recent)

Any fossil resources contained within these sediments will have been removed from their original deposition locations and, therefore, lack significant stratigraphic contextual data. Therefore, these deposits are considered to have a low potential for producing significant paleontological resources (PFYC 2) based on BLM (2016) guidelines.



5.2.2 Very Young Sedimentary Deposits (Q, Qa, Qc, Qf, Qt, Ql, Qhs, Qhe, Qhds) (Holocene)

Holocene-age deposits that are less than approximately 5,000 years old are typically too young to contain significant fossil resources (SVP, 2010), although they may shallowly overlie sensitive older (e.g., Pleistocene) deposits at variable depth. Localities containing important paleontological resources may exist in older Holocene-age deposits; however, significant discoveries are occasional and should be managed on a case-by-case basis based on BLM (2016) guidelines. Therefore, Holocene-age alluvium (Q, Qa), colluvium (Qc), alluvial fan (Qf), terrace deposits (Qt), lake deposits (Ql), sand deposits (Qhs), eolian, fluvial, lacustrine deposits (Qhe), and Holocene-age dune sand (Qhds) are considered to have a low potential for producing significant paleontological resources (PFYC 2) based on BLM (2016) guidelines.

5.2.3 Young Sedimentary Deposits (Qa, Qf, Qd, Qol, Qlmd, Qls, Qg) (Holocene to Pleistocene)

Holocene-age deposits that are less than approximately 5,000 years old are typically too young to contain significant fossil resources (SVP, 2010), although they may shallowly overlie sensitive older (e.g., Pleistocene) deposits at variable depth. Localities containing important paleontological resources may exist in older Holocene-age; however, significant discoveries are occasional and should be managed on a case-by-case basis (BLM, 2016). Additionally, numerous Ice Age taxa have been recovered from Pleistocene-age deposits throughout Lassen and Modoc counties as well as other areas of California (see Section 5.2.2.4). Therefore, Holocene- to Pleistocene-age alluvium (Qa), alluvial fan deposits (Qf), delta deposits of the Susan River (Qd), older lake deposits (Qol), near-shore and deltaic deposits of Lake Madeline (Qlmd), and colluvial gravel (Qg) are considered to have an unknown potential for producing paleontological resources (PFYC U) based on BLM (2016) guidelines, until more subsurface data is acquired. Additionally, fossils contained within landslide deposits may lack stratigraphic context due to displacement from the original area of deposition, thereby reducing the significance of the fossils. The resources, however, may retain some significance if any stratigraphic structure is preserved in the landslide masses. Therefore, Holocene- to Pleistocene-age landslide deposits (Qls) are considered to have an unknown potential for producing paleontological resources (PFYC U) based on BLM (2016) guidelines, until more subsurface data is acquired. Therefore, Holocene- to Pleistocene-age landslide deposits (Qls) are considered to have an unknown potential for producing paleontological resources (PFYC U) based on BLM (2016) guidelines, until more subsurface data is acquired.

5.2.4 Old Sedimentary Deposits (Qoa, Qof, Qpl, Qplg, Qos, Qpfd) (Pleistocene)

Numerous Ice Age taxa have been recovered from Pleistocene-age deposits throughout Lassen and Modoc counties as well as other areas of California. Fossils recorded from Pleistocene-age sediments in Lassen County include blue chub (Gila bicolor, Gila coerulea), chiselmouth (Acrocheilus), cyprinid fish (Ptychocheilus, Lavinia), catostomid fish (Chasmistes), Pacific salmon and trout (Oncorbyneus), deer mouse (Peromyscus), cotton rat (Sigmodon medius), antelope squirrel (Ammospermophilus), hare and jackrabbit (Lepus), cotton rabbit (Sylvilagus), dog (Canis), covote (Canis latrans), horse (Equus), camel (Camelops), pronghorn (Sphenophalos), bison (Bison latifrons), sabre-tooth cat (Smilodon), mastodon (Mammut pacificus), and mammoth (Mammuthus) (UCMP, 2020; Paleobiology Database [PBDB], 2020; Table 3). Fossils recorded from Pleistocene-age sediments in Modoc County include horse (Equus), musk oxen (Symbos), bison (Bison), camel (Camelidae), elephant (Proboscidea) (UCMP, 2020; PBDB, 2020; Table 3). Additional localities recorded from Pleistocene-age sedimentary deposits throughout central and southern California have produced specimens including mammoth (Mammuthus), mastodon (Mammut), camel (Camelidae), horse (Equidae), bison (Bison), giant ground sloth (Megatherium), peccary (Tayassuidae), cheetah (Acinonyx), lion (Panthera), saber-toothed cat (Smilodon), capybara (Hydrochoerus), dire wolf (Canis dirus), and numerous taxa of smaller mammals (Rodentia) (Jahns, 1954; Jefferson, 1991; Table 3). Therefore, Pleistocene-age older alluvium (Qoa), older fan deposits (Qof), near-shore deposits of Lake Lahontan (Qpl), gravel deposits of Lake Lahontan (Qplg), nonmarine sedimentary rocks (Qos), and fan delta deposits of Long Creek (Qpfd) are considered to have a moderate potential for producing paleontological resources (PFYC 3) based on BLM (2016) guidelines.



5.2.5 Very Old Sedimentary Deposits (Ps) (Pliocene)

Geologic units with informal names like Pliocene-age nonmarine sedimentary deposits (Ps), are not responsive to searches in the literature because they lack formal designation. However, online databases record numerous vertebrate fossils from similar Pliocene-age sedimentary sediments in Lassen and Modoc counties. Fossils recorded from Pliocene-age sedimentary deposits in Lassen County include dabbling duck (*Anas*), blue chub (*Gila coerulea*), Pacific salmon and trout (*Oncorhyncus*), chiselmouth (*Acrocheilus*), cyprinid fish (*Ptychocheilus*, *Lavinia*), catostomid fish (*Chasmistes*), common sucker (*Catostomus*), sculpin (*Cottus*), small cat (*Felis*), rabbit (*Hypolagus*), extinct horse (*Plesippus*), camel (*Titanotylopus*, *Hemiauchenia*), and American mountain deer (*Odocoileus lucasi*) (UCMP, 2020; PBDB, 2020; Table 3). Fossils recorded from Pliocene-age sedimentary deposits in Modoc County include pond frog (*Rana*), spiny lizard (*Sceloporus*), bird (Aves), dabbling duck (*Anas*), carp and minnow (Cyprinidae), blue chub (*Gila coerulea*), Pacific salmon and trout (*Oncorhyncus*), chiselmouth (*Acrocheilus*), cyprinid fish (*Ptychocheilus*, *Lavinia*), states), common sucker (*Catostomus*), bird (Aves), dabbling duck (*Anas*), carp and minnow (Cyprinidae), blue chub (*Gila coerulea*), Pacific salmon and trout (*Oncorhyncus*), chiselmouth (*Acrocheilus*), cyprinid fish (*Ptychocheilus*, *Lavinia*), catostomid fish (*Chasmistes*), common sucker (*Catostomus*), deer mouse (*Peromyscus*), small-eared shrew (*Cryptotis*), and mouse (*Mimonys sawrockensis*) (UCMP, 2020; PBDB, 2020; Table 3). Therefore, Pliocene-age nonmarine sedimentary deposits (Ps) are considered to have an unknown potential for producing paleontological resources (PFYC U) based on BLM (2016) guidelines until more lithological data is obtained.

5.2.6 Volcanic Rocks (Tmma, Tlma, Ttmb, Tvb, Tdrb, Tsbl, Tlrt, Tvgb, Tdgb, Tb, Ta, Tabpf, Tsht, Tvsa, Ttpw, Ttab, Trpt, Tsha, Tssa, Tsl, Tfcb, Tdct, Tesa, Tsab, Tsbu, Tvbi, Tld, Tlp, Tpvu, Tfp, Ttpf, Omv) (Pleistocene to Oligocene)

Igneous rocks are crystalline or non-crystalline rocks that form through the cooling and subsequent solidification of lava or magma. Volcanic (extrusive) igneous rocks form at the earth's surface when lava, which is formed by the partial melting of pre-existing plutonic rocks in the earth's crust or mantle due to increases in temperature, changes in pressure, or changes in geochemical composition, erupts and rapidly solidifies. Extreme temperatures in the environments in which most extrusive igneous rocks form prevent the preservation of fossils (e.g., basaltic and andesitic lava flows, pyroclastic flows). However, some volcanic deposits, namely ash and tuff, can harbor significant intact paleontological resources.

There are no specimens in the UCMP or PBDB specifically attributed to ash or tuff deposits within Lassen, Modoc, or Sierra counties. However, the Pliocene-age Alturas Formation, which includes tuff and volcaniclastic sandstone deposits as well as lake clays, has produced vertebrate fossils in Modoc County (UCMP, 2020; PBDB, 2020). Most of the listed localities do not specify which facies of the Alturas Formation the fossils were recovered from; however, several were reported from sandstone, volcaniclastic sandstone, and siltstone facies. Recorded specimens from the Alturas Formation include pond frog (*Rana*), spiny lizard (*Sceloporus*), bird (Aves), dabbling duck (*Anas*), carp and minnow (Cyprinidae), blue chub (*Gila coerulea*), Pacific salmon and trout (*Oncorhyncus*), chiselmouth (*Acrocheilus*), cyprinid fish (*Ptychocheilus*, *Lawinia*), catostomid fish (*Chasmistes*), common sucker (*Catostomus*), deer mouse (*Peromyscus*), small-eared shrew (*Cryptotis*), and mouse (*Mimomys sawrockensis*) (UCMP, 2020; PBDB, 2020; Table 3).

Pleistocene-age andesite and basalt of Northwest Madeline Volcano (Tmma), Pleistocene-age andesite and basalt (Tlma), Pleistocene-age basalt and andesite of Tule Mountain Volcano (Ttmb), Pleistocene-age andesite and basalt from local volcanoes (Tsab), Pliocene-age olivine basalt of Viewland (Tvb), Pliocene-age basalt and mafic andesite of Ducasse Reservoir (Tdrb), Pliocene-age basalt of Spanish Springs (Tsbu), Pliocene-age olivine basalt intrusives of Viewland (Tvbi), Pliocene-age basalt of the Vya Group (Tvgb), Pliocene- to Miocene-age Devils Garden Basalt (Tdgb), Pliocene- to Miocene-age basalt and andesite volcanoes (Tb), Pliocene- to Miocene-age Alturas Formation, pyroclastic flow (Tabpf), Miocene-age mafic andesites flows of Viewland shield (Tvsa), Miocene-age basalt of Three Peaks West Volcano (Ttpw), Miocene-age mafic andesite of Shinn Mountain (Tsha), Miocene-age mafic andesite of Spanish Springs Peak (Tssa), Miocene-age andesite and mafic andesite flows (Tsl), Miocene-age basalt of Franklin Creek (Tfcb), Miocene-age latite domes of Litchfield (Tld), Miocene-age volcanics of New Pine Creek, undifferentiated



(Tpvu), Miocene-age andesitic flows and pyroclastics (Tfp), Miocene-age basaltic flows and pyroclastics of Three Peaks (Ttpf), and Cenozoic-age matic andesite flows of East Shaffer shield (Tesa) are considered to have very low potential for producing significant paleontological resources (PFYC 1) based on BLM (2016) guidelines.

Pliocene-age basalt, mafic andesite, tuff of Spanish Springs (Tsbl), Pliocene-age tuff of Lava Rock Reservoir (Tlrt), Miocene-age basalt and andesite flows and breccias (Ttab), Miocene-age pyroclastic rocks of Sugar Hill (Tsht), Miocene-age latitic to andesitic flow breccias and tuffs of Litchfield (Tlp), Miocene-age tuff of Rye Patch Canyon (Trpt), and Oligocene-age tuff of Davis Creek (Tdct) are considered to have very low to low potential for producing significant paleontological resources (PFYC 2 to 1) based on BLM (2016) guidelines.

Pliocene- to Miocene-age Alturas Formation (Ta) is considered to have an unknown potential for producing paleontological resources (PFYC U) based on BLM (2016) guidelines. The unnamed and undifferentiated Oligocene- to Miocene-age rhyolite tuff and sedimentary rocks (Omv) are also considered to have an unknown potential for producing paleontological resources (PFYC U) based on BLM (2016) guidelines since fossils are known to occur in Oligocene- to Miocene-age sedimentary rocks in the region and it is uncertain which facies of this geologic unit is present in the Project vicinity.

5.2.7 Plutonic Rocks (Tovi, Kgd, KJgr) (Miocene and Mesozoic)

Plutonic rocks are formed by the slow cooling and solidification of molten rock (also known as magma) below the earth's surface. Extreme temperatures and the environments in which these intrusive igneous rocks form prevent the preservation of fossils. Therefore, Miocene-age hypabyssal intrusions (Tovi), Cretaceous-age hornblende-biotite granodiorite (Kgd), and Mesozoic-age granite and granodiorite (KJgr) are considered to have a very low potential for producing significant paleontological resources (PFYC 1) based on BLM (2016) guidelines.

| Institutional Locality Number/ Name | Geologic Unit | Taxon | Common Name | Location | Source |
|----------------------------------------------------------------------------------------------------------------------------------------------------------------------------------------------------------------------------------------------------------------------|--------------------------------------------|-----------------------------------------------------------------------------------------------------------------------------------------------------------------------------------------------------------------------------------------------------------------------------------------------------------------------------------------|------------------------------------------------------------------------------------------------------------------------------------------------------------------------------------------------------------------------------------------------------------------------------------------------------------|------------------|---------------------------------|
| UCMP V6562, V6575, V6576, V6566, V6567, V6560, V65124, V5000, V5222, V6979, V95041, V95042, V95072, V95022, V95023, V95024, V98178, V98179, V98180, V98181, V98184, V98185, V98186, V98187, V98188, V98189, V98190, V79031 | Pleistocene-age sedimentary deposits | Gila bicolor Gila coerulea Acrocheilus Ptychocheilus Lavinia Chasmistes Oncorhyncus Peromyscus Sigmodon medius Ammospermophilus Lepus Syhvilagus Canis Lepus Syhvilagus Canis latrans Equus Camelops Sphenophalos Bison latifrons Smilodon Mammut pacificus Mammuthus | blue chub blue chub chiselmouth cyprinid fish cyprinid fish catostomid fish Pacific salmon/trout deer mouse cotton rat antelope squirrel hare/jackrabbit cotton rabbit dog coyote horse camel pronghorn bison sabre-tooth cat mastodon mammoth | Lassen County | UCMP, 2020; PBDB, 2020 |

Table 3. Paleontological Literature and Record Search Results

STANTEC CONSULTING SERVICES, INC. ZAYO PRINEVILLE-TO-RENO FIBER-OPTIC INTERCONNECT PROJECT PROJECT NO.: CA20LASSENMODOCSIERRASTA01R



| Institutional Locality Number/ Name | Geologic Unit | Taxon | Common Name | Location | Source |
|-----------------------------------------------------------------------------------------------------------------------------------------------------------------------------------------------------------------------------------------|--------------------------------------------|-----------------------------------------------------------------------------------------------------------------------------------------------------------------------------------------------------|--------------------------------------------------------------------------------------------------------------------------------------------------------------------------------------------------------------------------|------------------------------------------|---------------------------------------|
| UCMP V5037, V6037, V6613, V6629 | Pleistocene-age sedimentary deposits | <i>Equus</i> <i>Symbos</i> <i>Bison</i> Camelidae Proboscidean | horse musk oxen bison camel elephant | Modoc County | UCMP, 2020; PBDB, 2020 |
| Not Reported | Pleistocene-age sedimentary deposits | Mammuthus Mammut Camelidae Equidae Bison Megatherium Tayassuidae Acinonyx Panthera Smilodon Hydrochoerus Canis dirus Rodentia | mammoth mastodon camel horse bison giant ground sloth peccary cheetah lion saber-tooth cat capybara dire wolf rodent | Southern and Central California | Jahns, 1954; Jefferson, 1991 |
| UCMP V95050, V95068, V95069, V95052, V95067, V95060, V95061, V95062, V95054, V95053, V95055, V95056, V95070, V95065, V95058, V95063, V95054, V95063, V95054, V95059, V95057, V98038, V98182, V98183 | Pliocene-age sedimentary deposits | Anas Gila coerulea Oncorhyncus Acrocheilus Ptychocheilus Chasmistes Catostomus Cottus Felis Hypolagus Plesippus Titanotylopus Hemiauchenia Odocoileus lucasi | dabbling duck blue chub Pacific salmon/trout chiselmouth cyprinid fish catostomid fish common sucker sculpin small cat rabbit extinct horse camel camel American mountain deer | Lassen County | UCMP, 2020; PBDB, 2020 |
| UCMP V95026, V95027, V95028, V95029, V95030, V95031, V95032, V95033, V95038 | Alturas Formation (Pliocene-age) | Rana Sceloporus Aves Anas Cyprinidae Gila coerulea Oncorhyncus Acrocheilus Ptychocheilus Chasmistes Catostomus Peromyscus Cryptotis Mimomys sawrockensis | pond frog spiny lizard bird dabbling duck carp/minnow blue chub Pacific salmon/trout chiselmouth cyprinid fish catostomid fish common sucker deer mouse small-eared shrew mouse | Modoc County | UCMP, 2020; PBDB, 2020 |



6.0 IMPACTS TO PALEONTOLOGICAL RESOURCES

Impacts on paleontological resources can generally be classified as either direct, indirect, or cumulative. Direct adverse impacts on surface or subsurface paleontological resources are the result of destruction by breakage and crushing as the result of surface disturbing actions including construction excavations. In areas that contain paleontologically sensitive geologic units, ground disturbance has the potential to adversely impact surface and subsurface paleontological resources of scientific importance. Without mitigation, these fossils and the paleontological data they could provide if properly recovered and documented, could be adversely impacted (damaged or destroyed), rendering them permanently unavailable to science and society.

Indirect impacts typically include those effects which result from the continuing implementation of management decisions and resulting activities, including normal ongoing operations of facilities constructed within a given project area. They also occur as the result of the construction of new roads and trails in areas that were previously less accessible. This increases public access and therefore increases the likelihood of the loss of paleontological resources through vandalism and unlawful collecting. Human activities that increase erosion also cause indirect impacts to surface and subsurface fossils as the result of exposure, transport, weathering, and reburial.

Cumulative impacts can result from incrementally minor but collectively significant actions taking place over a period of time. The incremental loss of paleontological resources over time as a result of constructionrelated surface disturbance or vandalism and unlawful collection would represent a significant cumulative adverse impact, because it would result in the destruction of non-renewable paleontological resources and the associated irretrievable loss of scientific information.

Excavations within the Project area that impact Pleistocene-age older alluvium (Qoa) (PFYC 3), Pleistoceneage older fan deposits (Qof) (PFYC 3), Pleistocene-age near-shore deposits of Lake Lahontan (Qpl) (PFYC 3), Pleistocene-age gravel deposits of Lake Lahontan (Qplg) (PFYC 3), Pleistocene-age nonmarine sedimentary rocks (Qos) (PFYC 3), or Pleistocene-age fan delta deposits of Long Creek (Qpfd) (PFYC 3) may well encounter scientifically important paleontological resources. Additionally, excavations within geologic units with unknown paleontological potential (PFYC U), including Holocene- to Pleistocene-age alluvium (Qa), Holocene- to Pleistocene-age alluvial fan deposits (Qf), Holocene- to Pleistocene-age delta deposits of the Susan River (Qd), Holocene to Pleistocene-age older lake deposits (Qol), Holocene- to Pleistocene-age near-shore and deltaic deposits of Lake Madeline (Qlmd), Holocene- to Pleistocene-age landslide deposits (Qls), Holocene- to Pleistocene-age colluvial gravel (Qg), Pliocene-age nonmarine sedimentary rocks (Ps), Pliocene- to Miocene-age Alturas Formation (Ta), and Oligocene- to Miocene-age rhyolite tuff and sedimentary rocks (Omy) may well encounter important paleontological resources if the sediments are conducive to fossilization. Surface grading or shallow excavations in sedimentary geologic units with low paleontological potential (PFYC 2) are unlikely to uncover significant fossil vertebrate remains since these units are either too young or not conducive to fossilization. Additionally, surface grading or shallow excavations entirely within artificial fill or previously disturbed sediments are also unlikely to uncover significant fossil vertebrate remains since, any recovered resources will lack stratigraphic context. However, these deposits may shallowly overlie older sedimentary deposits. Excavations entirely within volcanic and plutonic rocks with very low paleontological potential (PFYC 1) or very low to low potential (PFYC 2 to 1) are unlikely to encounter any fossil resources, because of the environments in which these rocks form.

Grading and other earthmoving activities may result in significant adverse direct impacts to paleontological resources throughout the majority of the Project area, if substantial excavations occur where older sedimentary deposits (PFYC 3 and U) occur at the surface or at depth. No indirect or cumulative impacts are anticipated from any of the planned Project activities.



8.0 CONCLUSIONS AND RECOMMENDATIONS

Construction excavations which disturb geologic units with moderate paleontological potential (PFYC 3) should be monitored by a professional paleontologist in conjunction with worker environmental training to reduce potential adverse impacts on scientifically important paleontological resources to a less than significant level. The timing and frequency (e.g., part-time vs. full-time) of monitoring should be determined by the professional paleontologist based on initial field observations and excavation activities. Additionally, excavations which disturb geologic units with unknown paleontological potential (PFYC U) should be initially monitored in order to inspect for the presence of sensitive sediments and any resources that may be harbored within. In the event that a highly fossiliferous facies is encountered, full-time monitoring should occur until excavations within that facies are complete. Worker environmental training of construction personnel is recommended for excavations impacting sedimentary geologic units with low paleontological potential (PFYC 2). No additional measures are recommended for excavations impacting volcanic and plutonic rock units with very low paleontological potential (PFYC 1) or very low to low potential (PFYC 2 to 1). A summary of the recommended monitoring procedures for each of the mile posts is provided in Appendix B.

Prior to construction, a Paleontological Mitigation Plan (PMP) should be prepared. It should provide detailed recommended monitoring locations; a description of a worker training program; detailed procedures for monitoring, fossil recovery, laboratory analysis, and museum curation; and notification procedures in the event of a fossil discovery by a paleontological monitor or other project personnel. Any subsurface bones or potential fossils that are unearthed during construction should be evaluated by a professional paleontologist as described in the PMP.

If you have any questions concerning the results for this study, please contact me at crichards@paleosolutions.com.

Sincerely,

Courtney Richards, M.S. Principal Paleontologist Paleo Solutions, Inc.

REFERENCES

- Bureau of Land Management (BLM). 2016. Potential Fossil Yield Classification system: BLM Instruction Memorandum No. 2016-124 (PFYC revised from USFS, 2008).
- California Department of Transportation (Caltrans). 2016. Caltrans Standard Environmental Reference, Chapter 8-Paleonotlogy. Last updated: June 23, 2016. Available online at: http://www.dot.ca.gov/ser/vol1/sec3/physical/Ch08Paleo/chap08paleo.htm
- County of Lassen General Plan. 2000. Available online: http://featherriver.org/_db/files/80_Lassen CountyGeneralPlan_TOC.pdf
- County of Modoc General Plan. 2019. Available online: http://www.co.modoc.ca.us/departments/ planning/general-plan

County of Sierra General Plan. 2018. Available online: https://www.sierracounty.ca.gov/260/General-Plan

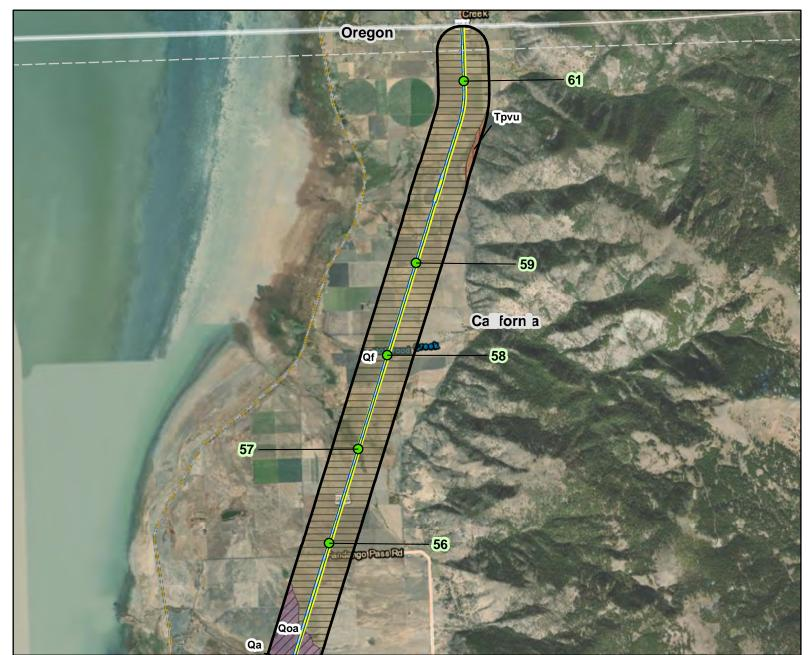


- Grose, T.L.T., G.J. Saucedo, and D.L. Wagner. 2014a. Geologic Map of the Eagle Lake 30' x 60' Quadrangle, Lassen County, California. California Geological Society. Scale (1:100,000).
- Grose, T.L.T., G.J. Saucedo, and D.L. Wagner. 2014b. Preliminary Geologic Map of the Susanville 30' x 60' Quadrangle, California. California Geological Society. Scale (1:100,000).
- Grose, L.T., A.E. Egger, and M.D. O'Neal. 2016. Geologic Map of the Alturas 30' x 60' Quadrangle, California. California Geological Society. Scale (1:100,000).
- Grose, T.L.T., A.E. Egger, and M.D. O'Neal. 2017. Geologic Map of the Cedarville 30' x 60' Quadrangle, Modoc County, California. California Geological Society. Scale (1:100,000).
- Jahns, R.H., ed. 1954. Geology of Southern California. State of California, Department of Natural Resources, Bulletin 170, Volume 1.
- Jefferson, G.T. 1991. A Catalogue of late Quaternary Vertebrates from California: Part two, Mammals. Natural History Museum of Los Angeles, Technical Report #7.
- Murphey, P.C. and D. Daitch. 2007. Paleontological overview of oil shale and tar sands areas in Colorado, Utah and Wyoming: U.S. Department of Energy, Argonne National Laboratory Report Prepared for the U.S. Department of Interior Bureau of Land Management, 468 p. and 6 maps (scale 1:500,000).
- Murphey, P.C., G.E. Knauss, L.H. Fisk, T.A. Deméré, and R.E. Reynolds. 2019. Best Practices in Mitigation Paleontology: Proceedings of the San Diego Society of Natural History, May 1, 2019. p. 4-37.
- Norris, R.M. and R.W. Webb. 1990. Geology of California, 2nd Edition: John Wiley and Sons, Inc. New York. Pp. 412-435.
- Paleo Biology Database (PBDB). 2020. Online Fossil Locality Database, accessed April 20-25: Online: https://paleobiodb.org
- Saucedo, G.J. and D.L. Wagner. 1992. Geologic Map of the Chico Quadrangle, California. California Division of Mines and Geology, Regional Geologic Map 7A. Scale (1:250, 000).
- Society of Vertebrate Paleontologists (SVP). 2010. Standard Procedures for the Assessment and Mitigation of Adverse Impacts to Paleontological Resources. 11 p.
- University of California Museum of Paleontology (UCMP). 2020. Online search of the University of California Museum of Paleontology database, accessed April 20-25. Online: https://ucmpdb.berkeley.edu



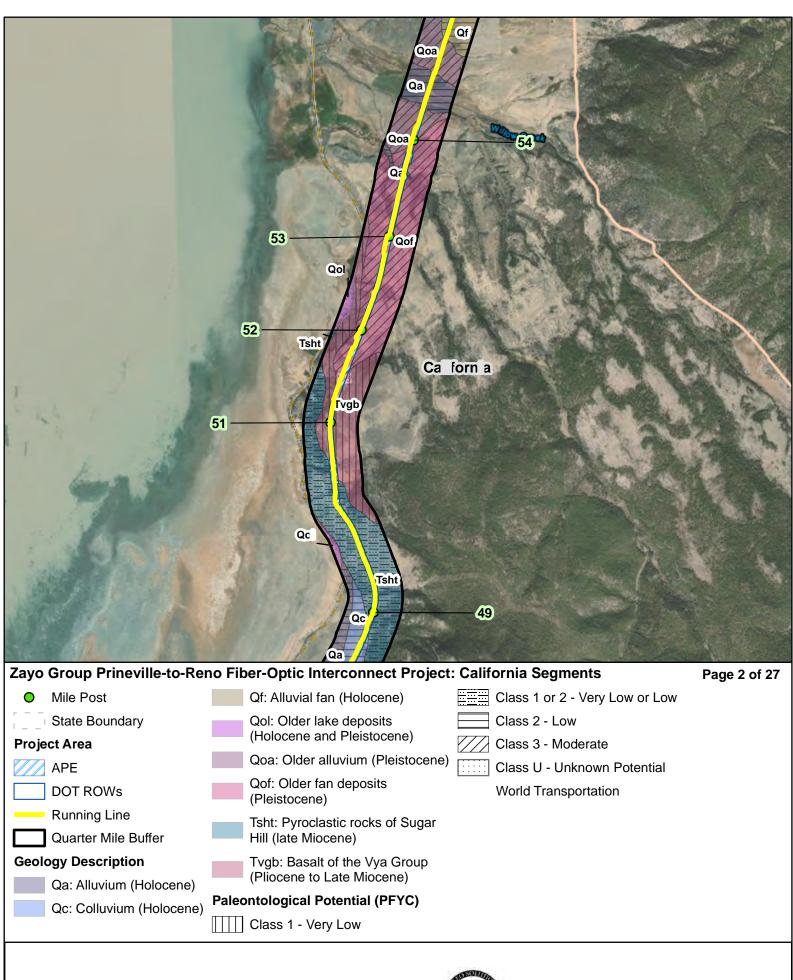
APPENDIX A

Geology and Paleosensitivity Maps



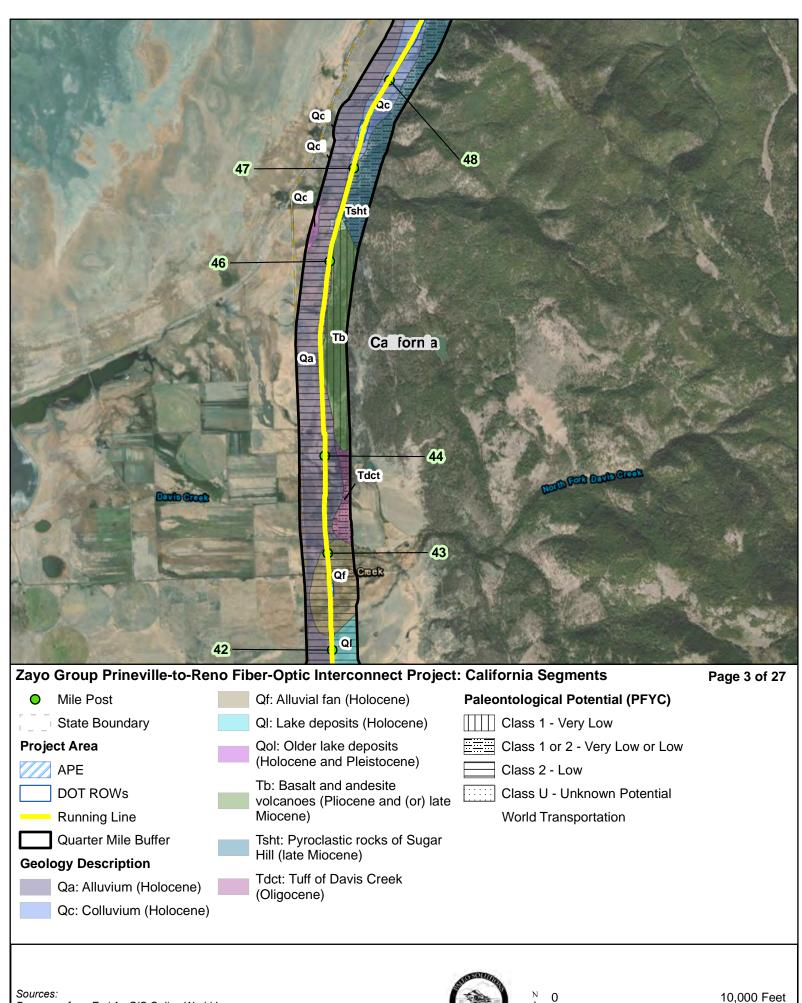
| Zayo Group Prineville-to-Re | no Fiber-Optic Interconnect Project: California Segments | Page 1 of 27 |
|------------------------------------------------------------------------------------------------|------------------------------------------------------------------|--------------|
| Mile Post | Qoa: Older alluvium (Pleistocene) | |
| Project Area | Tpvu: Volcanics of New Pine Creek, undifferentiated (Miocene) | |
| APE | Paleontological Potential (PFYC) | |
| DOT ROWs | Class 1 - Very Low | |
| Running Line | Class 2 - Low | |
| Quarter Mile Buffer | Class 3 - Moderate | |
| Geology Description | World Transportation | |
| Qa: Alluvium (Holocene) | | |
| Qf: Alluvial fan (Holocene) | | |
| | | |
| | | |
| Sources: Base map from Esri ArcGIS Online World Preliminary Geologic Map of the Cedarvil | | 10,000 Feet |

Sources: Base map from Esri ArcGIS Online World Imagery Preliminary Geologic Map of the Cedarville 30' × 60' Quadrangle, Modoc County, California, Grose, Thomas L.T., Egger, Anne E., and O'Neal, Matt D., 1:100,000 (2017)

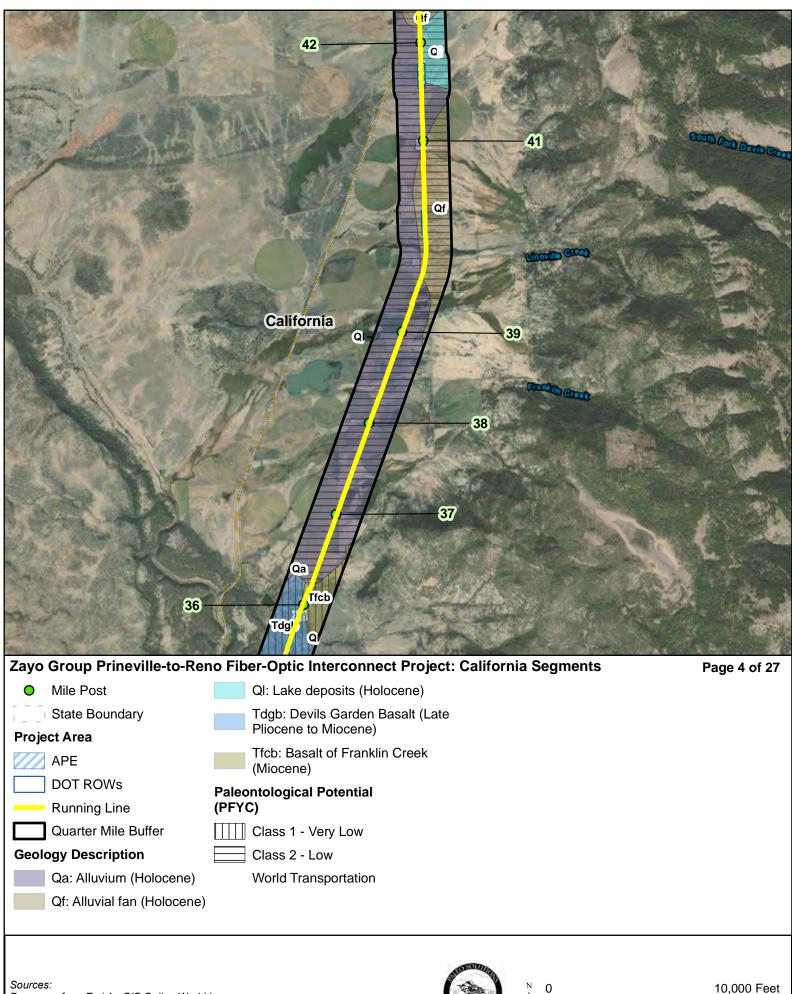


Sources: Base map from Esri ArcGIS Online World Imagery Preliminary Geologic Map of the Cedarville 30' × 60' Quadrangle, Modoc County, California, Grose, Thomas L.T., Egger, Anne E., and O'Neal, Matt D., 1:100,000 (2017)

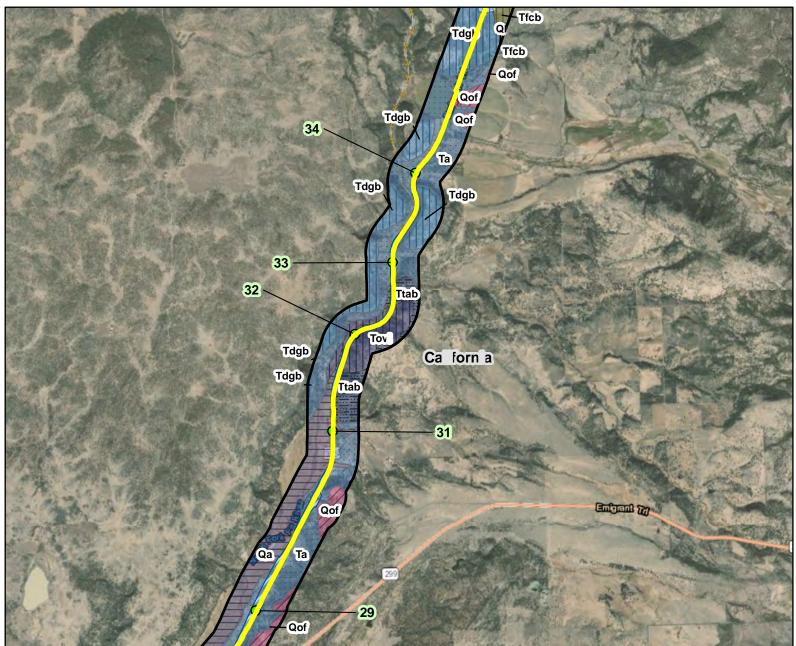




Base map from Esri ArcGIS Online World Imagery Preliminary Geologic Map of the Cedarville 30' × 60' Quadrangle, Modoc County, California, Grose, Thomas L.T., Egger, Anne E., and O'Neal, Matt D., 1:100,000 (2017)



Base map from Esri ArcGIS Online World Imagery Preliminary Geologic Map of the Cedarville 30' × 60' Quadrangle, Modoc County, California, Grose, Thomas L.T., Egger, Anne E., and O'Neal, Matt D., 1:100,000 (2017)



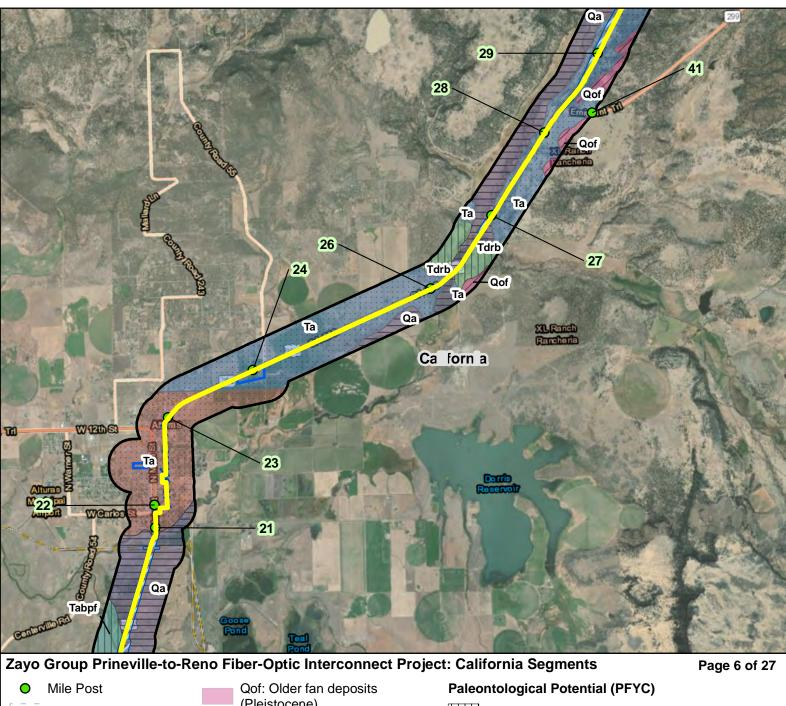
| Mile Post | Qof: Older fan deposits | Paleontological Potential (PFYC) | |
|------------------------------|---------------------------------------------|----------------------------------|--|
| State Boundary | (Pleistocene) | Class 1 - Very Low | |
| Project Area | Ta: Alturas Formation (Pliocene to Miocene) | Class 1 or 2 - Very Low or Low | |
| APE | Tdgb: Devils Garden Basalt (Late | Class 2 - Low | |
| DOT ROWs | Pliocene to Miocene) | Class 3 - Moderate | |
| Running Line | Tfcb: Basalt of Franklin Creek | Class U - Unknown Potential | |
| Quarter Mile Buffer | (Miocene) | World Transportation | |
| Geology Description | Tovi: Hypabyssal intrusions (Miocene) | | |
| Qa: Alluvium (Holocene) | Ttab: Basalt and andesite flows | | |
| QI: Lake deposits (Holocene) | and breccias (Miocene) | | |
| | | | |

Sources: Base map from Esri ArcGIS Online World Imagery Preliminary Geologic Map of the Cedarville 30' × 60' Quadrangle, Modoc County, California, Grose, Thomas L.T., Egger, Anne E., and O'Neal, Matt D., 1:100,000 (2017)



^ℕ 0

1



State Boundary

Project Area

- APE
- DOT ROWs
- Potential Laydown Yards
- **Running Line**

Quarter Mile Buffer

Geology Description

Qa: Alluvium (Holocene)

(Pleistocene)

Tabpf: Alturas Formation; Pyroclastic flow (Miocene and early Pliocene)

Ta: Alturas Formation; Tuff and volcaniclastic rocks (Miocene and early Pliocene)

Ta: Alturas Formation (Pliocene to Miocene)

Tdrb: Basalt of Dorris Reservoir (Pliocene and (or) Miocene)

Class 1 - Very Low

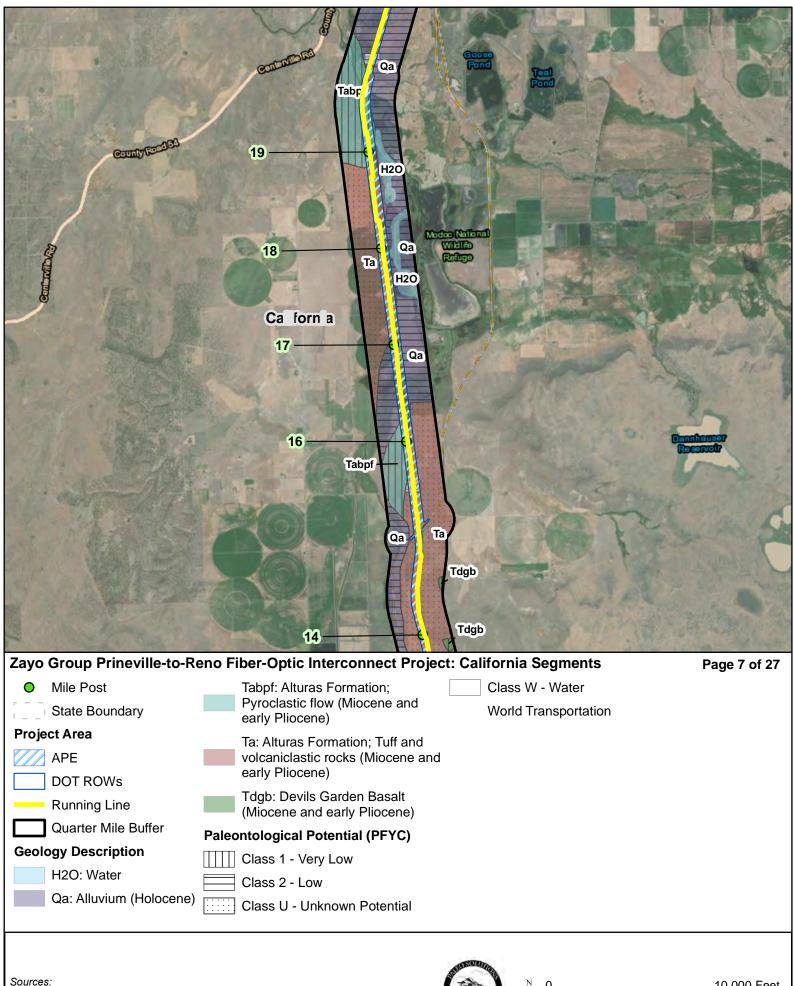
- Class 2 Low
- Class 3 Moderate
- ::::: Class U - Unknown Potential

World Transportation

Sources:

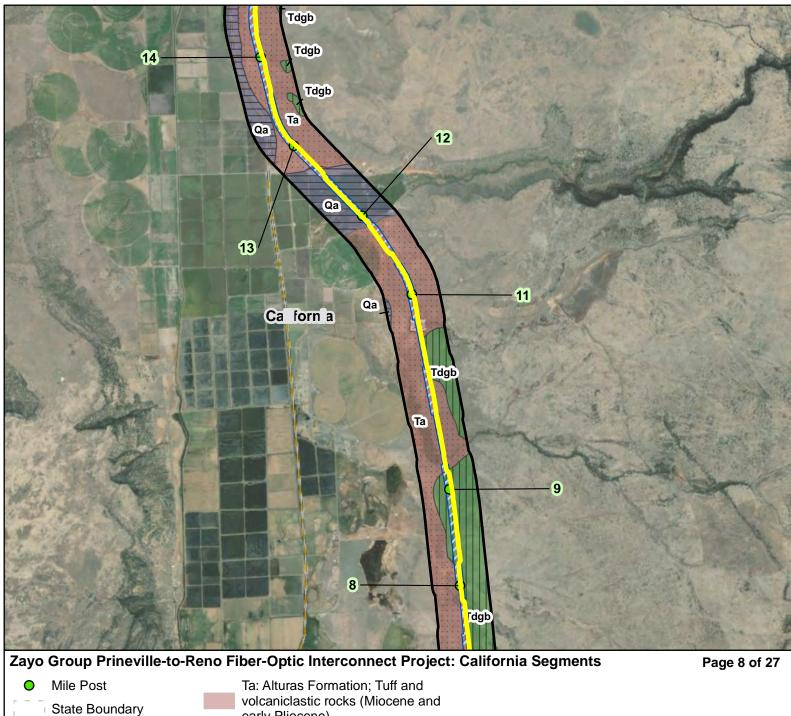
Base map from Esri ArcGIS Online World Imagery Preliminary Geologic Map of the Alturas 30' × 60' Quadrangle, California by Thomas L.T. Grose, Anne E. Egger, and Matt D. O'Neal (2016), 1:100,000 scale Preliminary Geologic Map of the Cedarville 30' × 60' Quadrangle, Modoc County, California, Grose, Thomas L.T., Egger, Anne E., and O'Neal, Matt D., 1:100,000 (2017)





Base map from Esri ArcGIS Online World Imagery Preliminary Geologic Map of the Alturas 30' × 60' Quadrangle, California by Thomas L.T. Grose, Anne E. Egger, and Matt D. O'Neal (2016), 1:100,000 scale

0



Project Area

APE

DOT ROWs

Running Line

Quarter Mile Buffer

Geology Description

Qa: Alluvium (Holocene)

early Pliocene)

Tdgb: Devils Garden Basalt (Miocene and early Pliocene)

Paleontological Potential (PFYC)

Class 1 - Very Low

Class 2 - Low

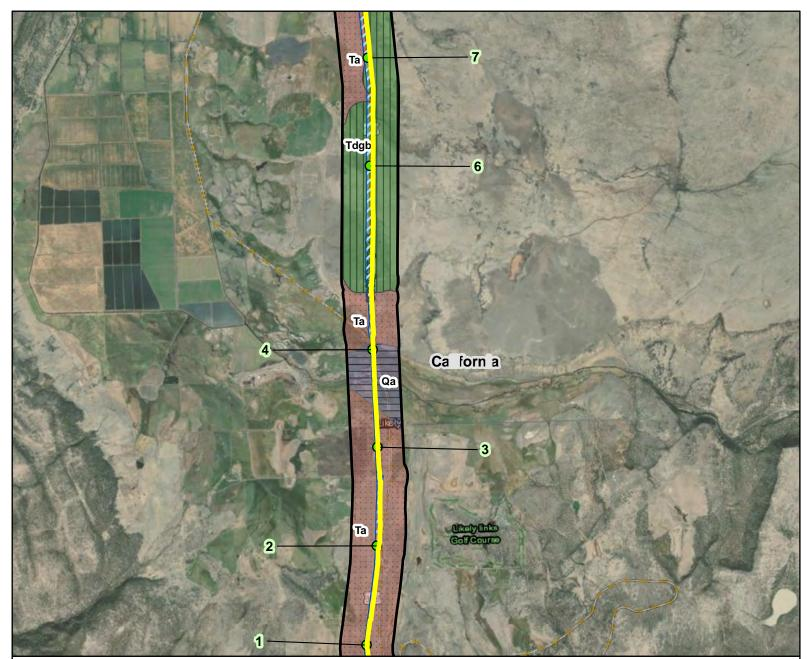
Class U - Unknown Potential

World Transportation

Sources: Base map from Esri ArcGIS Online World Imagery Preliminary Geologic Map of the Alturas 30' × 60' Quadrangle, California by Thomas L.T. Grose, Anne E. Egger, and Matt D. O'Neal (2016), 1:100,000 scale



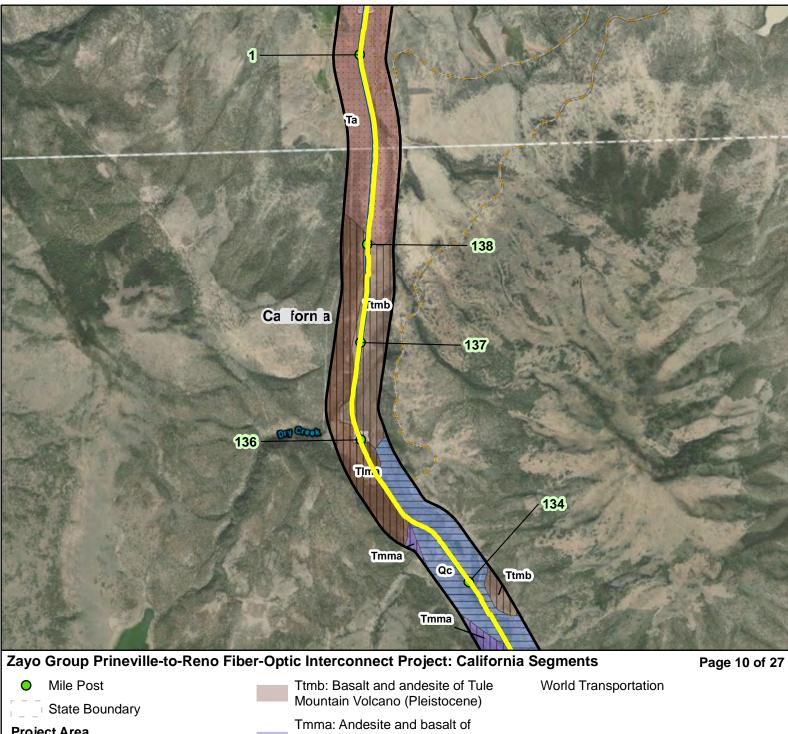
0

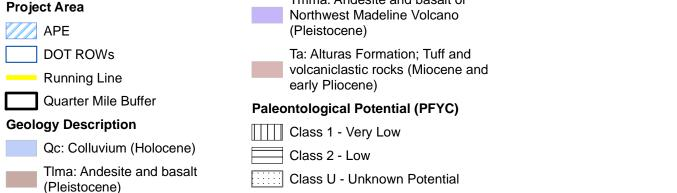


| Zayo Group Prineville-to-R | eno Fiber-Optic Interconnect Project: California Segments | Page 9 of 27 |
|-------------------------------------------------------|----------------------------------------------------------------------|--------------|
| Mile Post State Boundary | Ta: Alturas Formation; Tuff and volcaniclastic rocks (Miocene and | |
| Project Area | early Pliocene) Tdgb: Devils Garden Basalt | |
| APE | (Miocene and early Pliocene) | |
| DOT ROWs | Paleontological Potential (PFYC) | |
| Running Line | Class 1 - Very Low | |
| Quarter Mile Buffer | Class 2 - Low | |
| Geology Description | Class U - Unknown Potential | |
| Qa: Alluvium (Holocene) | World Transportation | |
| | | |
| | | |
| | | |
| C | Standard | |



.





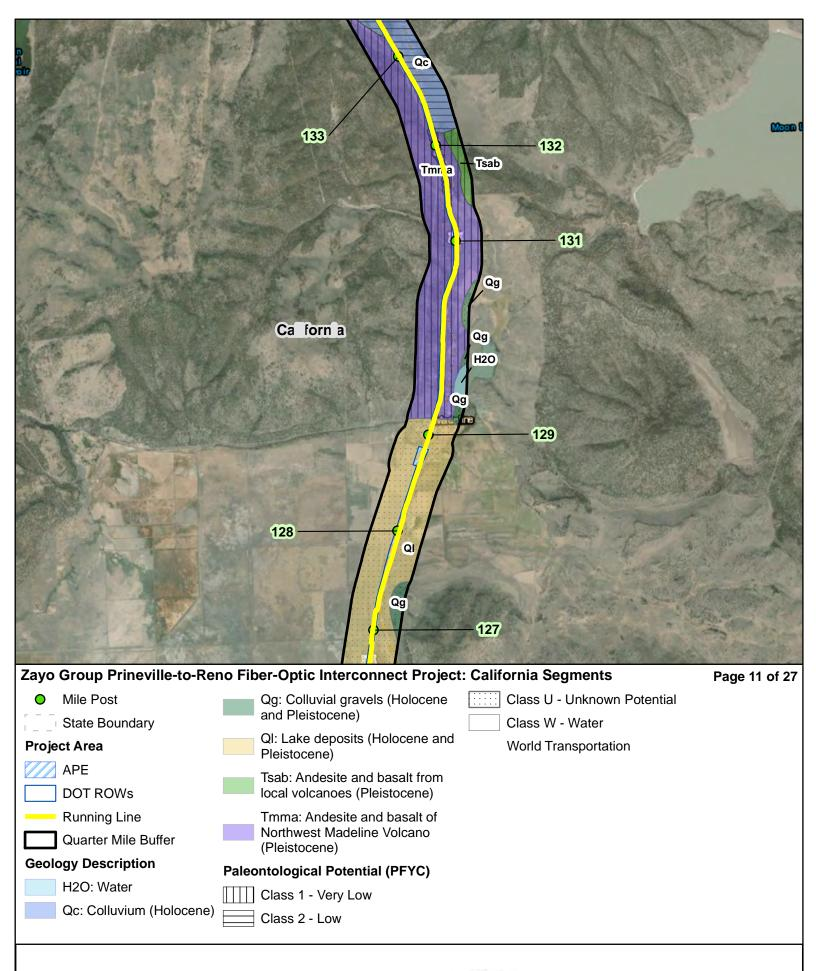
Sources: Base map from Esri ArcGIS Online World Imagery Preliminary Geologic Map of the Alturas 30' × 60' Quadrangle, California by Thomas L.T. Grose, Anne E. Egger, and Matt D. O'Neal (2016), 1:100,000 scale



N

0

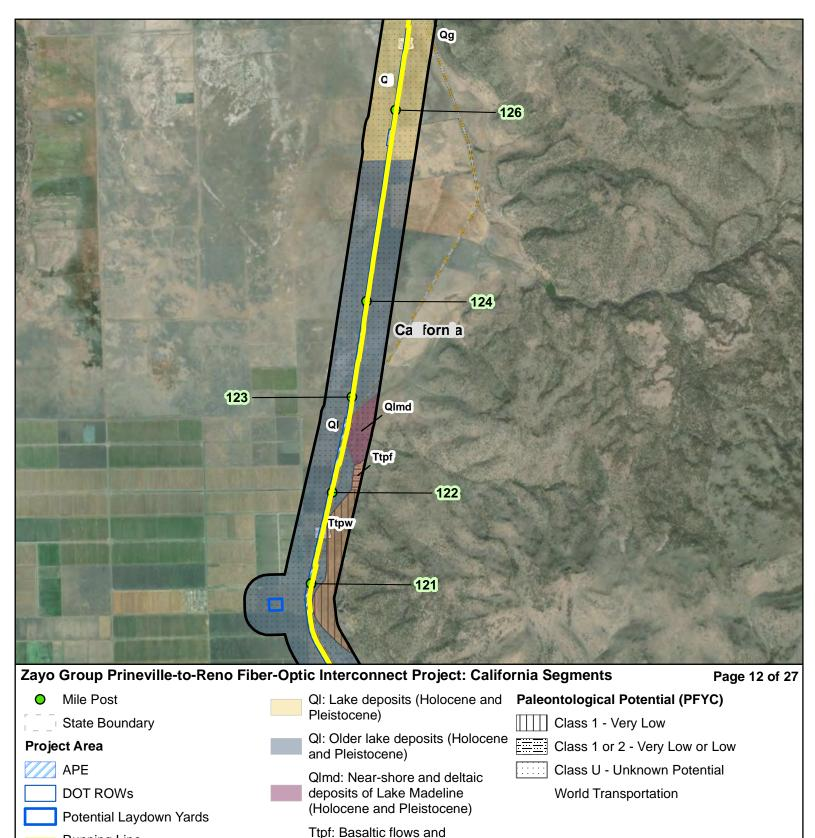
.



Sources: Base map from Esri ArcGIS Online World Imagery Preliminary Geologic Map of the Alturas 30' × 60' Quadrangle, California by Thomas L.T. Grose, Anne E. Egger, and Matt D. O'Neal (2016), 1:100,000 scale

N

.



pyroclastics of Three Peaks

Ttpw: Basalt of Three Peaks

West volcano (Miocene)

(Miocene)

Running Line

Quarter Mile Buffer

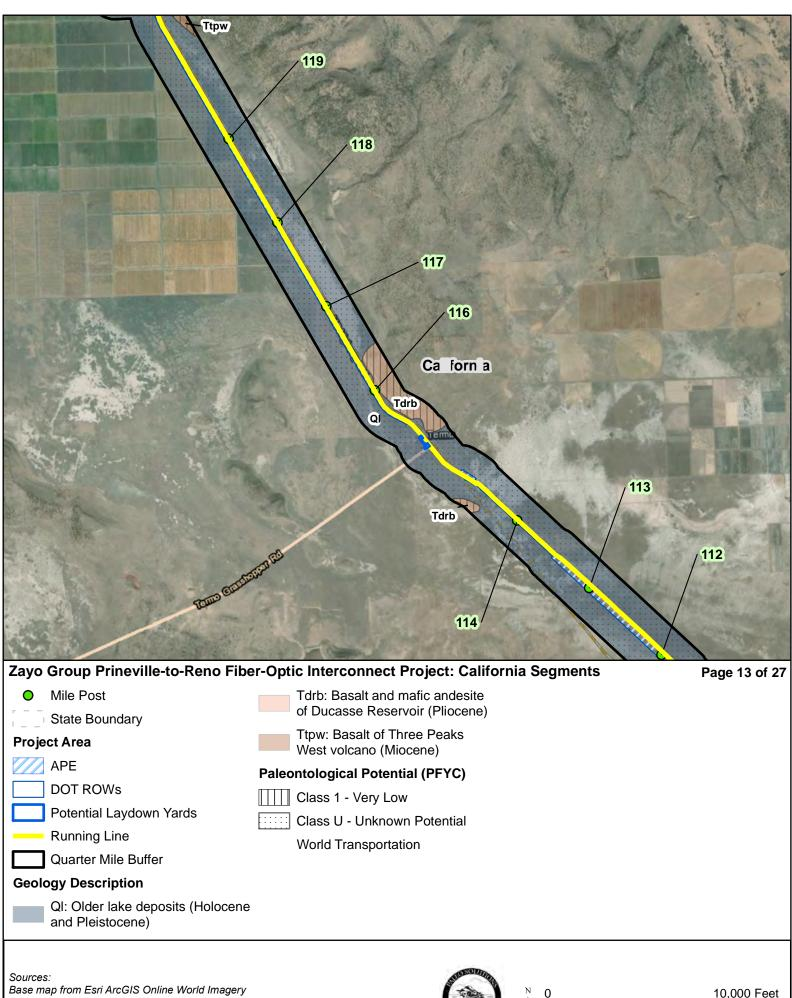
Geology Description

Qg: Colluvial gravels (Holocene and Pleistocene)

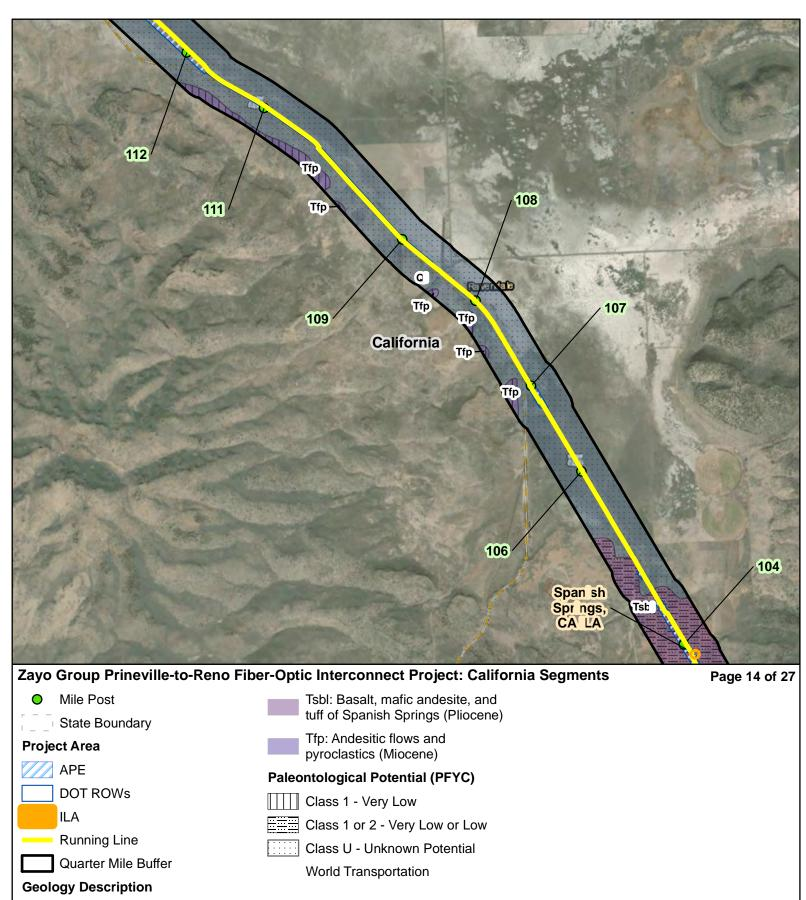
Sources:

Base map from Esri ArcGIS Online World Imagery Preliminary Geologic Map of the Alturas 30' × 60' Quadrangle, California by Thomas L.T. Grose, Anne E. Egger, and Matt D. O'Neal (2016), 1:100,000 scale Preliminary Geologic Map of the Eagle Lake 30' x 60' Quadrangle, Lassen County, California by Thomas L.T. Grose, George J. Saucedo, and David L. Wagner (2014), 1:100,000 scale





Preliminary Geologic Map of the Eagle Lake 30' x 60' Quadrangle, Lassen County, California by Thomas L.T. Grose, George J. Saucedo, and David L. Wagner (2014), 1:100,000 scale



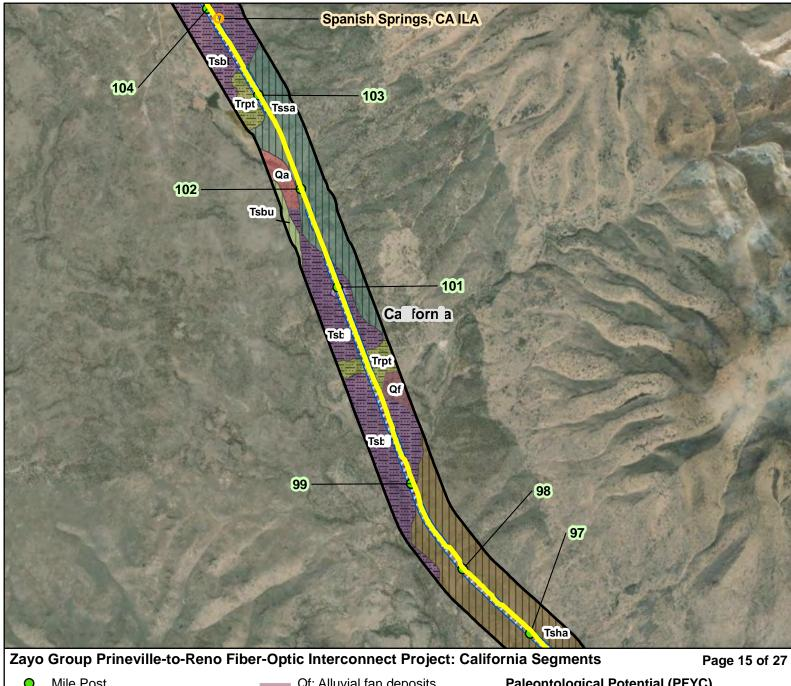
QI: Older lake deposits (Holocene and Pleistocene)

Sources:

Base map from Esri ArcGIS Online World Imagery Preliminary Geologic Map of the Eagle Lake 30' x 60' Quadrangle, Lassen County, California by Thomas L.T. Grose, George J. Saucedo, and David L. Wagner (2014), 1:100,000 scale



0



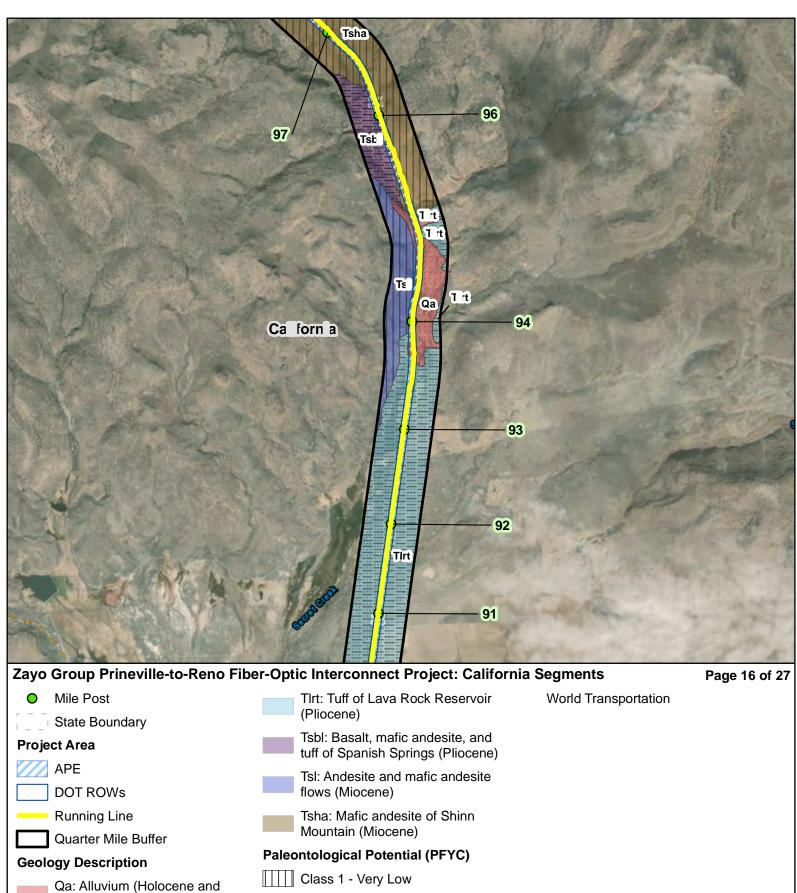


Sources:

Base map from Esri ArcGIS Online World Imagery Preliminary Geologic Map of the Eagle Lake 30' x 60' Quadrangle, Lassen County, California by Thomas L.T. Grose, George J. Saucedo, and David L. Wagner (2014), 1:100,000 scale



0



Class 1 or 2 - Very Low or Low

Class U - Unknown Potential

Sources:

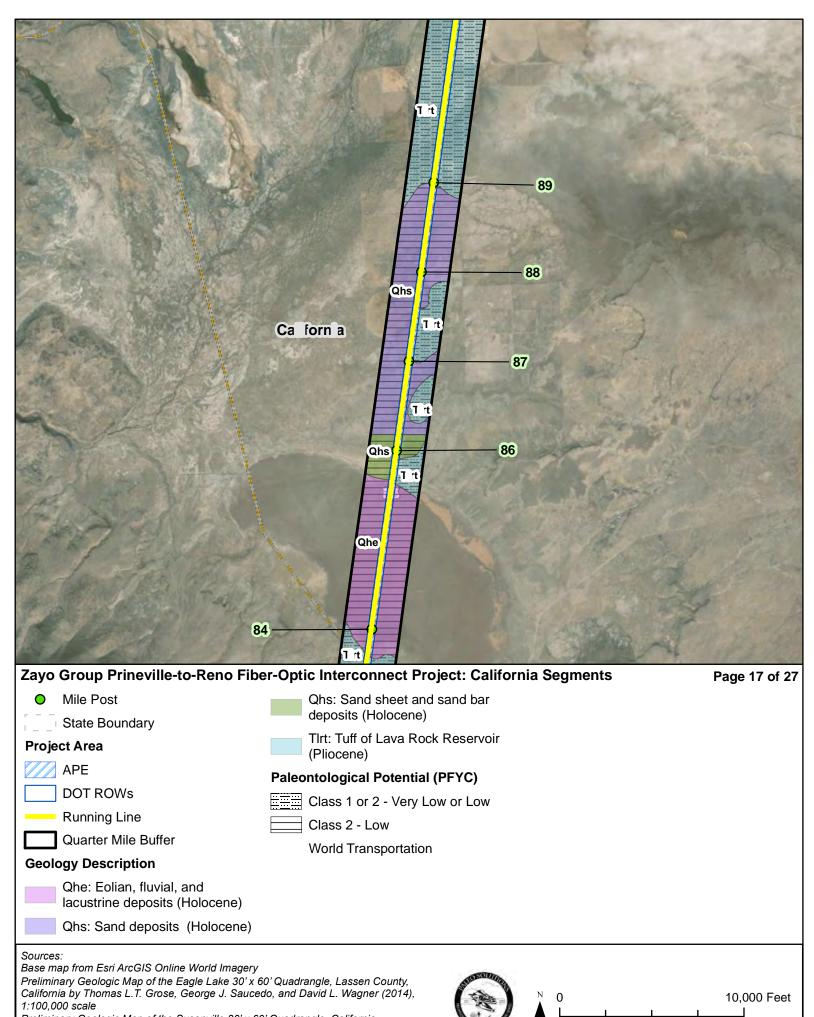
Pleistocene)

Base map from Esri ArcGIS Online World Imagery Preliminary Geologic Map of the Eagle Lake 30' x 60' Quadrangle, Lassen County, California by Thomas L.T. Grose, George J. Saucedo, and David L. Wagner (2014), 1:100,000 scale

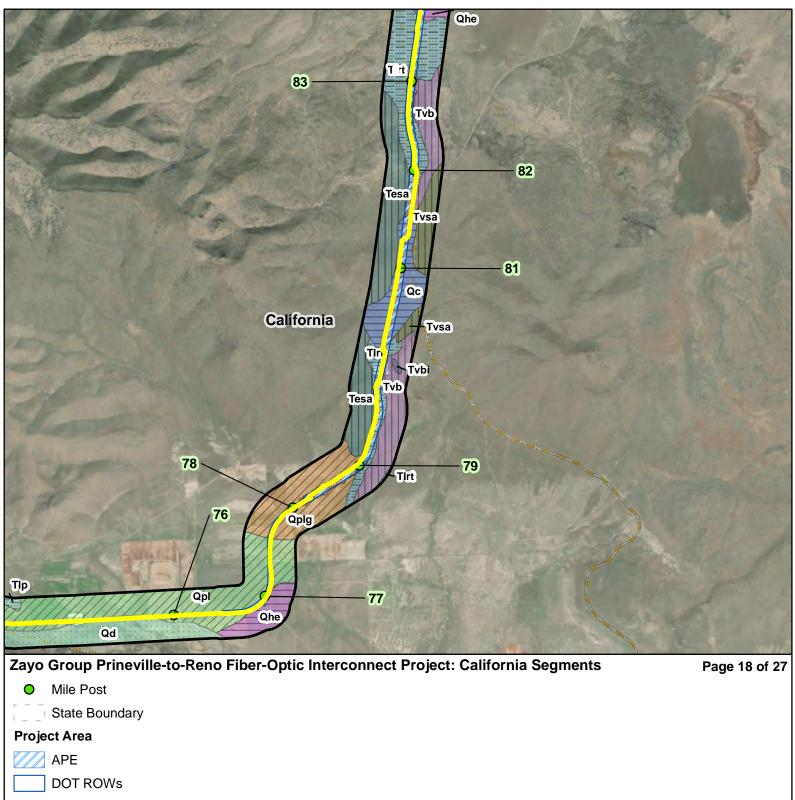


.

0



Preliminary Geologic Map of the Susanville 30' x 60' Quadrangle, California, Grose, Thomas L.T., Saucedo, George J., and Wagner, David L., 1:100,000 (2014)



Running Line

Quarter Mile Buffer

Geology Description

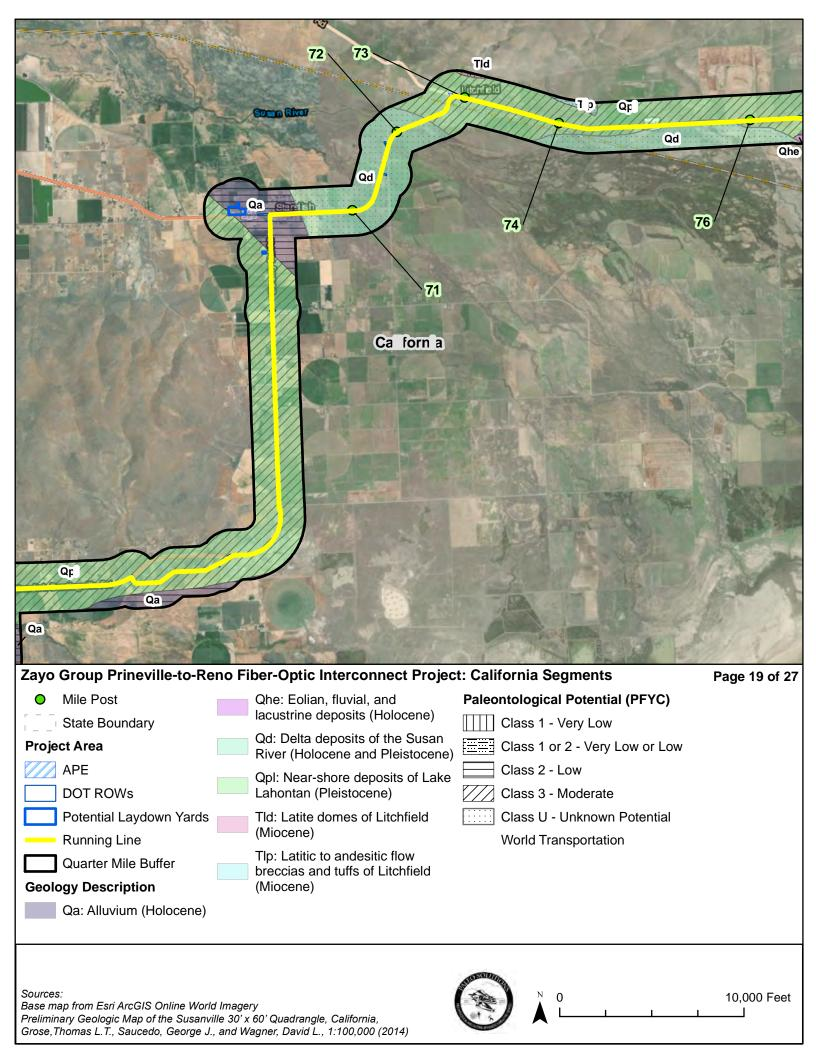
Qc: Colluvium (Holocene)

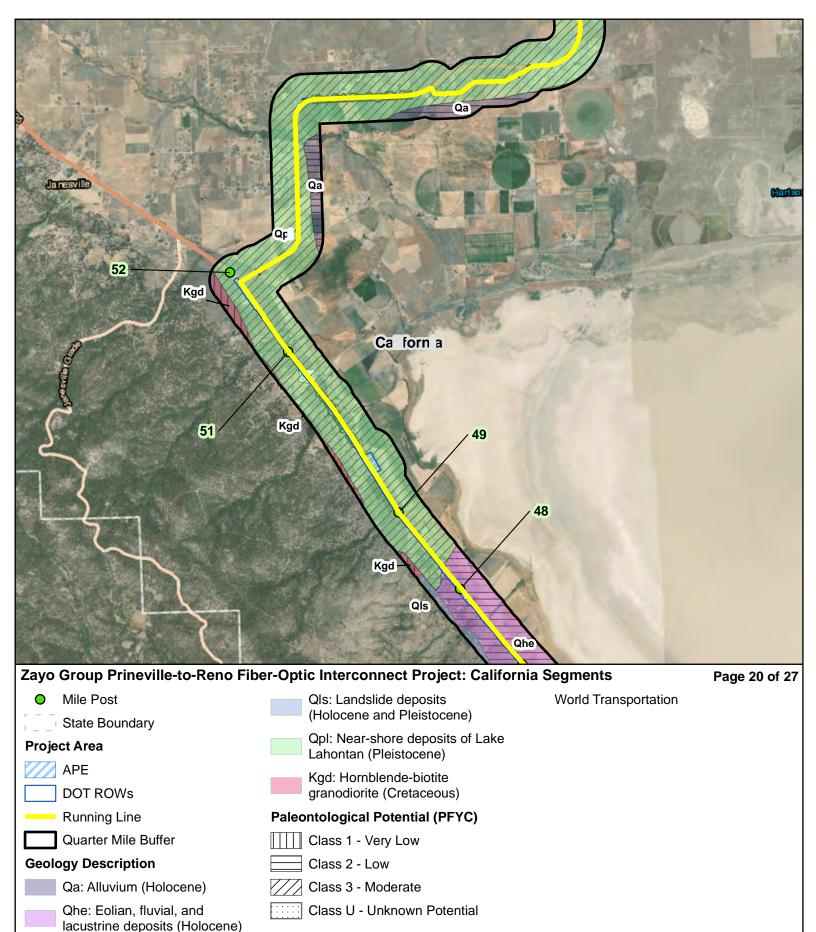
Qhe: Eolian, fluvial, and lacustrine deposits (Holocene)

Qd: Delta deposits of the Susan River (Holocene and Pleistocene)

Sources: Qpl: Near-shore deposits of Lake Base makabontan (Pleistor and) orld Imagery Preliminary Geologic Map of the Susanville 30' x 60' Quadrangle, California, Grose, Thomas L.T. Stat Ceap Stisgel J., ake Wagner, David L., 1:100,000 (2014) - Lahontan (Pleistocene)



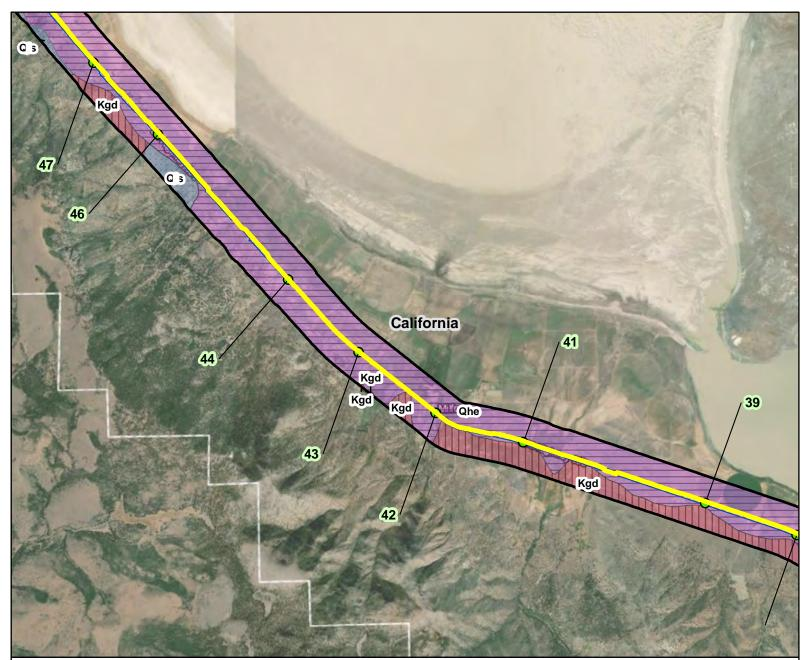




Sources: Base map from Esri ArcGIS Online World Imagery Preliminary Geologic Map of the Susanville 30' x 60' Quadrangle, California, Grose, Thomas L.T., Saucedo, George J., and Wagner, David L., 1:100,000 (2014)



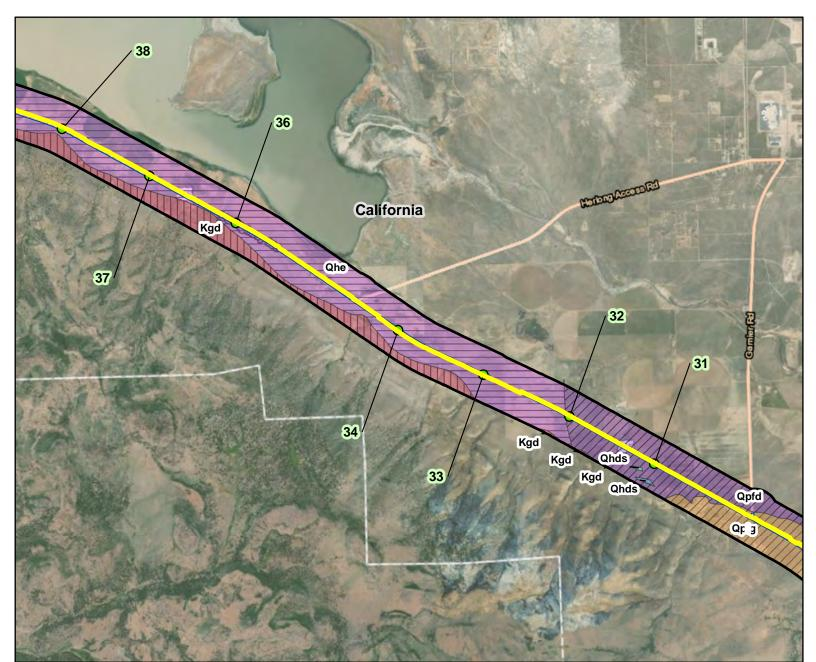
0



| Zayo Group Prineville-to-Reno Fib | er-Optic Interconnect Project: California Segments | Page 21 of 27 |
|----------------------------------------------------------|-------------------------------------------------------|---------------|
| Mile Post State Boundary | Qls: Landslide deposits (Holocene and Pleistocene) | |
| Project Area | Kgd: Hornblende-biotite granodiorite (Cretaceous) | |
| APE | Paleontological Potential (PFYC) | |
| DOT ROWs | Class 1 - Very Low | |
| Running Line | Class 2 - Low | |
| Quarter Mile Buffer | Class U - Unknown Potential | |
| Geology Description | World Transportation | |
| Qhe: Eolian, fluvial, and lacustrine deposits (Holocene) | | |
| | | |
| | | |

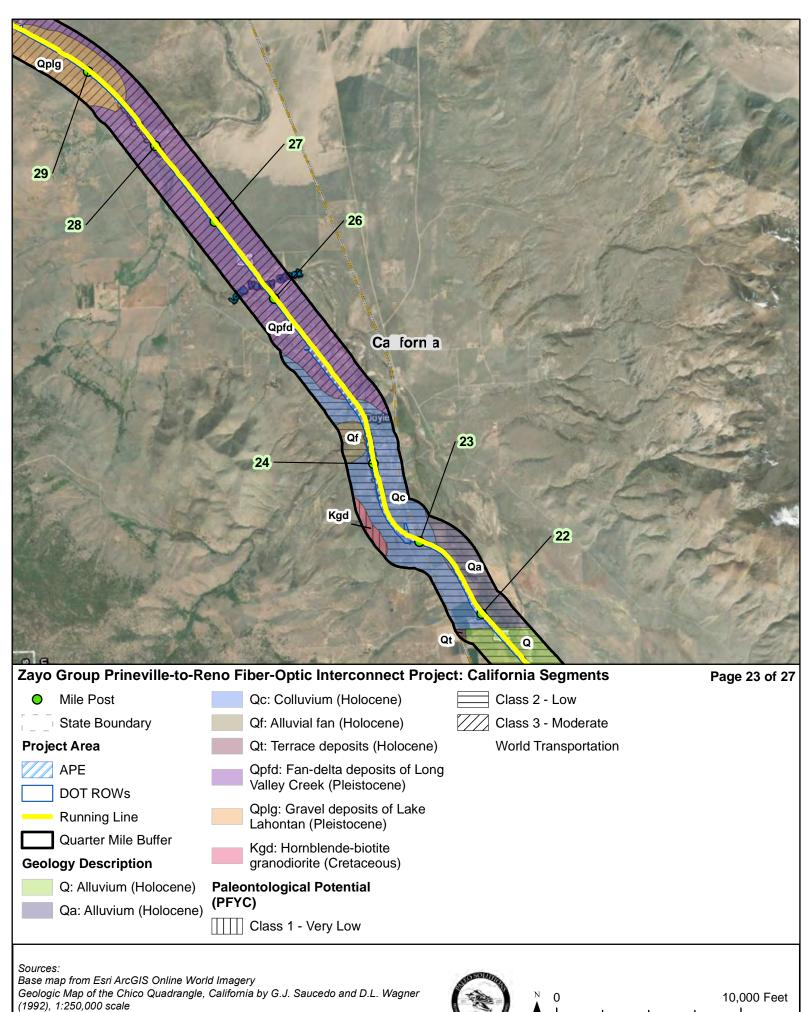


0

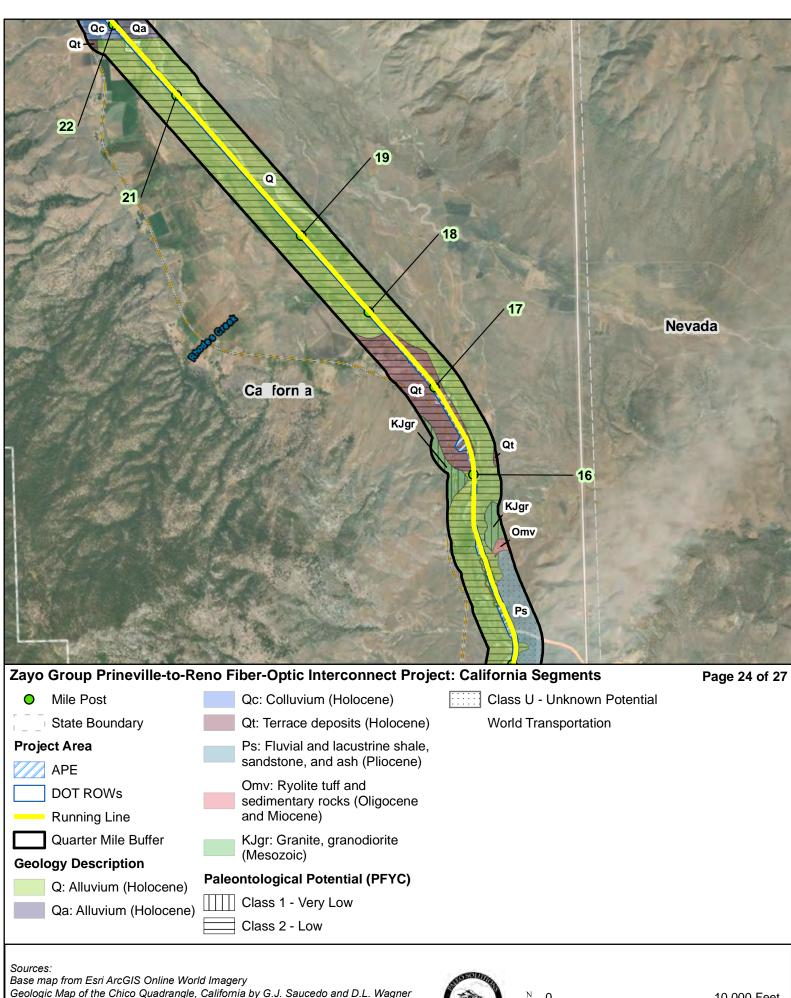


| Zayo Group Prineville-to-Reno Fib | er-Optic Interconnect Project: California Segments | Page 22 of 27 |
|-------------------------------------------------------------|----------------------------------------------------------------|---------------|
| Mile Post State Boundary | Qpfd: Fan-delta deposits of Long Valley Creek (Pleistocene) | |
| Project Area | Qplg: Gravel deposits of Lake Lahontan (Pleistocene) | |
| APE DOT ROWs | Kgd: Hornblende-biotite granodiorite (Cretaceous) | |
| Running Line Quarter Mile Buffer | Paleontological Potential (PFYC) | |
| Geology Description Qhds: Dune Sand (Holocene) | Class 1 - Very Low | |
| Qhe: Eolian, fluvial, and lacustrine deposits (Holocene) | Class 3 - Moderate World Transportation | |





Preliminary Geologic Map of the Susanville 30' x 60' Quadrangle, California, Grose,Thomas L.T., Saucedo, George J., and Wagner, David L., 1:100,000 (2014)



(1992), 1:250,000 scale Preliminary Geologic Map of the Susanville 30' x 60' Quadrangle, California, Grose, Thomas L.T., Saucedo, George J., and Wagner, David L., 1:100,000 (2014)



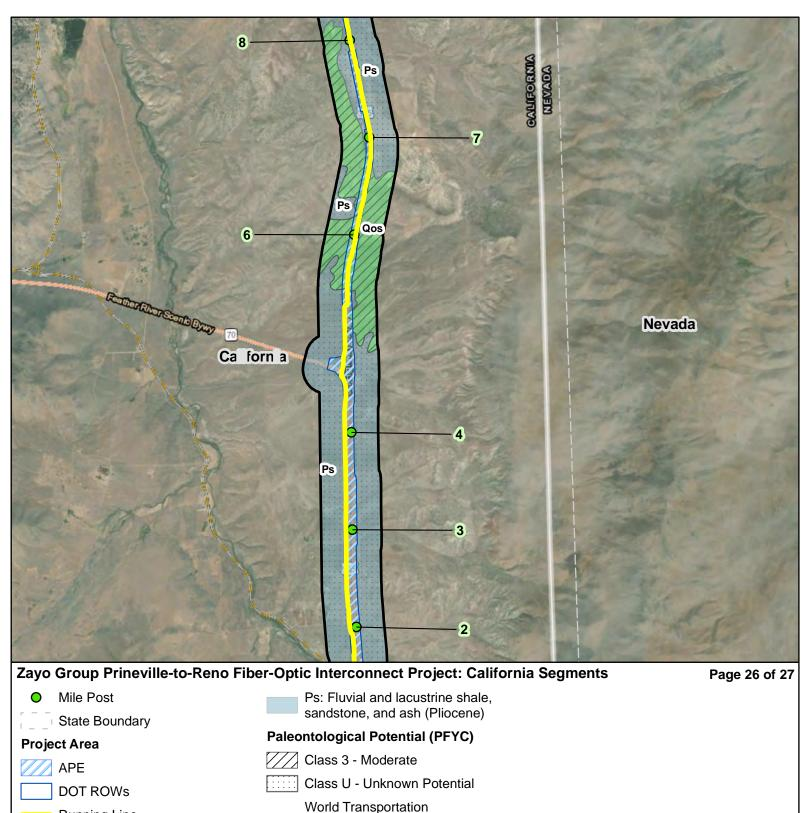
| <image/> | | |
|----------------------------------------------------------------------------------------------------------------------------------|--------------------------------------------------------------------------------------------------------------------------------------------------------------------------------------------------------------------------------|--------------------------|
| MY PERSONAL | | a per per person |
| | er-Optic Interconnect Project: Californi | a Segments Page 25 of 27 |
| Mile Post | 4 A | a Segments Page 25 of 27 |
| Mile Post State Boundary | er-Optic Interconnect Project: Californi Ps: Fluvial and lacustrine shale, | a Segments Page 25 of 27 |
| Mile Post State Boundary Project Area | er-Optic Interconnect Project: Californi Ps: Fluvial and lacustrine shale, sandstone, and ash (Pliocene) | a Segments Page 25 of 27 |
| Mile Post State Boundary Project Area APE | er-Optic Interconnect Project: Californi Ps: Fluvial and lacustrine shale, sandstone, and ash (Pliocene) Paleontological Potential (PFYC) | a Segments Page 25 of 27 |
| Mile Post State Boundary Project Area APE DOT ROWs | Ps: Fluvial and lacustrine shale, sandstone, and ash (Pliocene) Paleontological Potential (PFYC) Class 2 - Low | a Segments Page 25 of 27 |
| Mile Post State Boundary Project Area APE DOT ROWs Running Line | Ps: Fluvial and lacustrine shale, sandstone, and ash (Pliocene) Paleontological Potential (PFYC) Class 2 - Low Class 3 - Moderate | a Segments Page 25 of 27 |
| Mile Post State Boundary Project Area APE DOT ROWs | Pr-Optic Interconnect Project: Californi Ps: Fluvial and lacustrine shale, sandstone, and ash (Pliocene) Paleontological Potential (PFYC) Class 2 - Low Class 3 - Moderate Class U - Unknown Potential | a Segments Page 25 of 27 |

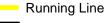
Qos: Nonmarine sedimentary rocks (Pleistocene)



N 0 ▲ I

.







Geology Description

Qos: Nonmarine sedimentary rocks (Pleistocene)

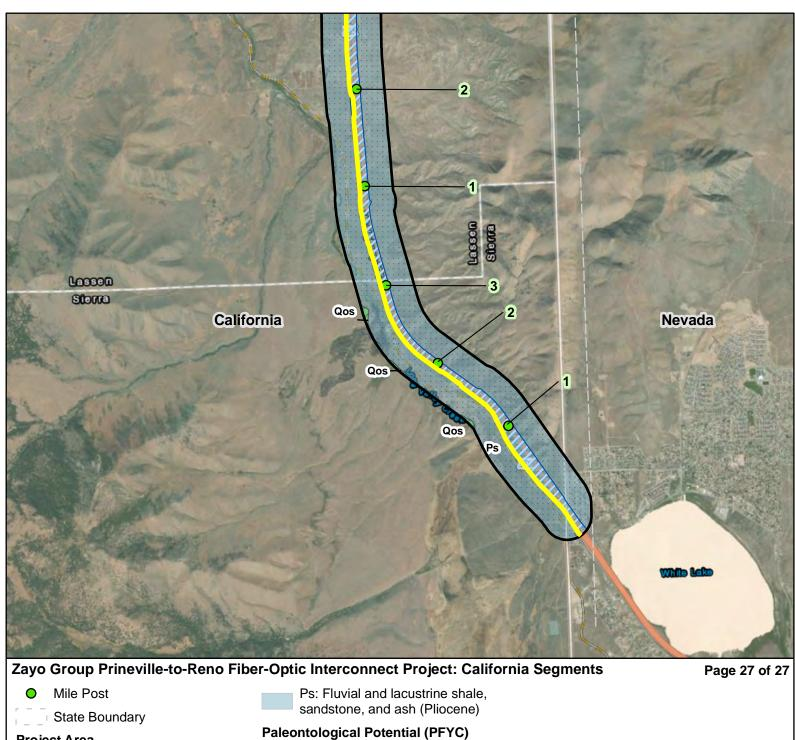
Sources: Base map from Esri ArcGIS Online World Imagery Geologic Map of the Chico Quadrangle, California by G.J. Saucedo and D.L. Wagner (1992), 1:250,000 scale



N

0

.



Class 3 - Moderate

World Transportation

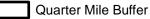
Class U - Unknown Potential

Project Area





- Running Line



Geology Description

Qos: Nonmarine sedimentary rocks (Pleistocene)



N

0



APPENDIX B

Monitoring Requirement by Mile Posts

| Lassen County | | | | |
|---------------------------------|--------------------------------------------------------------------------------------------------------------------------------------------------------------------------------------------------------------------------------------------------------------------------------------------------------------------------------------------------------|--------------------------------------------------------------------------------------------------------------|------------------------------|--|
| Mile Post (Lassen County) | Geologic Formation and Map Symbol | PFYC Sensitivity | Monitoring Recommendation | |
| 0 to 10 | Ps: Fluvial and lacustrine shale, sandstone, and ash (Pliocene); Qos: Nonmarine sedimentary rocks (Pleistocene) | nd ash (Pliocene); os: Nonmarine sedimentary rocks Class U - Unknown Potential; Class 3 Moderate | | |
| 10 to 16 | Ps: Fluvial and lacustrine shale, sandstone, and ash (Pliocene); Q: Alluvium (Holocene) | Class U - Unknown Potential; Class 2 - Low | Monitor Ps areas | |
| 16 to 24 | Q: Alluvium (Holocene); Qt: Terrace deposits (Holocene); Qc: Colluvium (Holocene) | Class 2 - Low | No Monitoring | |
| 24 | Qc: Colluvium (Holocene) | Class 2 - Low | No Monitoring | |
| 24-25 | Qc: Colluvium (Holocene); Qf: Alluvial Fan (Holocene); Qpfd: Fan-delta deposits of Long Valley Creek (Pleistocene) | Class 2 - Low; Class 3 - Moderate | Monitor Qpfd areas | |
| 25 to 32 | Qpfd: Fan-delta deposits of Long Valley Creek (Pleistocene); Qplg: Gravel deposits of Lake Lahontan (Pleistocene) | Class 3 - Moderate | Monitor | |
| 33 to 43 | Qhe: Eolian, fluvial, and lacustrine deposits (Holocene); Kgd: Hornblende-biotite granodiorite (Cretaceous) | Class 2 - Low; Class 1 - Very Low | No Monitoring | |
| 44 to 48 | Qhe: Eolian, fluvial, and lacustrine deposits (Holocene) | Class 2 - Low | No Monitoring | |
| 48 to 49 | Qhe: Eolian, fluvial, and lacustrine deposits (Holocene); Qpl: Near-shore deposits of Lake Lahontan (Pleistocene) | Class 2 - Low; Class 3 - Moderate | Monitor Qpl areas | |
| 49 to 70 | Qpl: Near-shore deposits of Lake Lahontan (Pleistocene) | Class 3 - Moderate | Monitor | |
| 70 to 71 | Qa: Alluvium (Holocene); Qpl: Near-shore deposits of Lake Lahontan (Pleistocene); Qd: Delta deposits of the Susan River (Holocene and Pleistocene) | Class 2 - Low; Class 3 - Moderate; Class U - Unknown Potential | Monitor Qpl and Qd areas | |
| 71 to 79 | Qpl: Near-shore deposits of Lake Lahontan(Pleistocene);Qplg: Gravel deposits of Lake Lahontan(Pleistocene);Qd: Delta deposits of the Susan River(Holocene and Pleistocene) | Class 3 - Moderate; Class U - Unknown Potential | Monitor | |
| 79 to 93 | Qc: Colluvium (Holocene); Qhe: Eolian, fluvial, and lacustrine deposits (Holocene); Qhs: Sand deposits (Holocene); Qhs: Sand sheet and sand bar deposits (Holocene); Tlrt: Tuff of Lava Rock Reservoir (Pliocene); Tesa: Mafic andesite flows of East Shaffer shield (Cenozoic); Tvb: Olivine basalt of Viewland (Pliocene) | Class 2 - Low; Class 1 or 2 - Very Low or Low; Class 1 - Very Low | No Monitoring | |

| Lassen County | | | | | |
|---------------------------------|----------------------------------------------------------------------------------------------------------------------------------------------------------------------------------------------------------------------------------------------------------------------------------------------------------------------------------------------------|---------------------------------------------------------------------------------------------|--------------------------------------------------|--|--|
| Mile Post (Lassen County) | Geologic Formation and Map Symbol | PFYC Sensitivity | Monitoring Recommendation Monitor Qa areas | | |
| 93 to 95 | Qa: Alluvium (Holocene and Pleistocene); Tlrt: Tuff of Lava Rock Reservoir (Pliocene); Tsl: Andesite and mafic andesite flows (Miocene) | Class U - Unknown Potential; Class 1 or 2 - Very Low or Low; Class 1 - Very Low | | | |
| 95 to 104 | Tlrt: Tuff of Lava Rock Reservoir (Pliocene); Tsbl: Basalt, mafic andesite, and tuff of Spanish Springs (Pliocene); Trpt: Tuff of Rye Patch Canyon (Miocene) Tsl: Andesite and mafic andesite flows (Miocene); Tsha: Mafic andesite of Shinn Mountain (Miocene); Tssa: Mafic andesite of Spanish Springs Peak (Miocene) | Class 1 or 2 - Very Low or Class 1 - Very Low | No Monitoring | | |
| 104 to 105 | QI: Older lake deposits (Holocene and Pleistocene); Tsbl: Basalt, mafic andesite, and tuff of Spanish Springs (Pliocene) | Class U - Unknown Potential; Class 1 or 2 - Very Low or Low | Monitoring in Ql areas | | |
| 105 to 129 | Ql: Older lake deposits (Holocene and Pleistocene); Ql: Lake deposits (Holocene and Pleistocene) | Class U - Unknown Potential | Monitor | | |
| 129 to 130 | Ql: Lake deposits (Holocene and Pleistocene); Tmma: Andesite and basalt of Northwest Madeline Volcano (Pleistocene) | Class U - Unknown Potential; Class 1 - Very Low | Monitor Ql areas | | |
| 130 to 138 | Tmma: Andesite and basalt of Northwest Madeline Volcano (Pleistocene); Tlma: Andesite and basalt (Pleistocene); Ttmb: Basalt and andesite of Tule Mountain Volcano (Pleistocene) Qc: Colluvium (Holocene) | Class 1 - Very Low; Class 2 - Low | No Monitoring | | |
| 138/1 (Modoc County) | Ta: Alturas Formation; Tuff and volcaniclastic rocks (Miocene and early Pliocene) | Class U - Unknown Potential | Monitor | | |

| | Modoc County | | | | |
|--------------------------------|------------------------------------------------------------------------------------------------------------------------------------------------------------------------------------|---------------------------------------------------------------------|------------------------------|--|--|
| Mile Post (Modoc County) | Geologic Formation and Map Symbol | PFYC Sensitivity | Monitoring Recommendation | | |
| 0 to 3 | Ta: Alturas Formation; Tuff and volcaniclastic rocks (Miocene and early Pliocene) | Class U - Unknown Potential | Monitor | | |
| 3 to 5 | Qa: Alluvium (Holocene); Ta: Alturas Formation; Tuff and volcaniclastic rocks (Miocene and early Pliocene); Tdgb: Devils Garden Basalt (Miocene and early Pliocene) | Class 2 - Low; Class U - Unknown Potential Class 1 - Very Low | Monitor Ta areas | | |
| 5 to 9 | Tdgb: Devils Garden Basalt (Miocene and early Pliocene) | Class 1 - Very Low | No Monitoring | | |

| | Modoc County | | | | | |
|--------------------------------|-------------------------------------------------------------------------------------------------------------------------------------------------------------------------------------------------|------------------------------------------------------------------------------|------------------------------|--|--|--|
| Mile Post (Modoc County) | Geologic Formation and Map Symbol | PFYC Sensitivity | Monitoring Recommendation | | | |
| 9 to 13 | Qa: Alluvium (Holocene); Tdgb: Devils Garden Basalt (Miocene and early Pliocene); Ta: Alturas Formation; Tuff and volcaniclastic rocks (Miocene and early Pliocene) | Class 2 - Low Class 1 - Very Low; Class U - Unknown Potential | Monitor Ta areas | | | |
| 13 to 16 | Ta: Alturas Formation; Tuff and volcaniclastic rocks (Miocene and early Pliocene) | Class U - Unknown Potential | Monitor | | | |
| 16 to 17 | Qa: Alluvium (Holocene); Tabpf: Alturas Formation; Pyroclastic flow (Miocene and early Pliocene) | Class 2 - Low Class 1 - Very Low | No Monitoring | | | |
| 17 to 19 | Ta: Alturas Formation; Tuff and volcaniclastic rocks (Miocene and early Pliocene) | Class U – Unknown | Monitor | | | |
| 19 to 21 | Qa: Alluvium (Holocene); Tabpf: Alturas Formation; Pyroclastic flow (Miocene and early Pliocene) | Class 2 - Low Class 1 - Very Low | No Monitoring | | | |
| 21 to 26 | Ta: Alturas Formation; Tuff and volcaniclastic rocks (Miocene and early Pliocene); Ta: Alturas Formation (Pliocene to Miocene) | Class U - Unknown Potential | Monitor | | | |
| 26 to 27 | Qa: Alluvium (Holocene); Tdrb: Basalt of Dorris Reservoir (Pliocene and/or Miocene) | Class 2 - Low; Class 1 - Very Low | No Monitoring | | | |
| 27 to 31 | Ta: Alturas Formation (Pliocene to Miocene) | Class U - Unknown Potential | Monitor | | | |
| 31 to 32 | Qa: Alluvium (Holocene); Tovi: Hypabyssal intrusions (Miocene); Ttab: Basalt and andesite flows and breccias (Miocene) | Class 2 - Low; Class 1 - Very Low; Class 1 or 2 - Very Low or Low | No Monitoring | | | |
| 32 to 33 | Tovi: Hypabyssal intrusions (Miocene); Ttab: Basalt; Ta: Alturas Formation (Pliocene to Miocene) | Class 1 - Very Low Class U - Unknown Potential | Monitoring in Ta areas | | | |
| 33 to 35 | Ta: Alturas Formation (Pliocene to Miocene); Qof: Older fan deposits (Pleistocene) | Class U - Unknown Potential Class 3 - Moderate | Monitor | | | |
| 35 to 36 | Ta: Alturas Formation (Pliocene to Miocene); Tdgb: Devils Garden Basalt (Late Pliocene to Miocene); Tfcb: Basalt of Franklin Creek (Miocene); Qof: Older fan deposits (Pleistocene) | Class U - Unknown Potential; Class 1 - Very Low; Class 3 - Moderate | Monitor Ta and Qof areas | | | |

| | Modoc County | | | | | |
|--------------------------------|-------------------------------------------------------------------------------------------------------------------------------------------------------------------------------------------------------------------------------------------------------------------------------------------------------------------------------------------------------------------------------------------------------------------------------------|----------------------------------------------------------------------------|------------------------------|--|--|--|
| Mile Post (Modoc County) | Geologic Formation and Map Symbol | PFYC Sensitivity | Monitoring Recommendation | | | |
| 36 to 51 | Qa: Alluvium (Holocene); Qf: Alluvial fan (Holocene); Ql: Lake deposits (Holocene); Qc: Colluvium (Holocene); Tdgb: Devils Garden Basalt (Late Pliocene to Miocene); Tfcb: Basalt of Franklin Creek (Miocene) Tb: Basalt and andesite volcanoes (Pliocene and/or late Miocene); Tsht: Pyroclastic rocks of Sugar Hill (late Miocene); Tvgb: Basalt of the Vya Group (Pliocene to Late Miocene); | Class 2 - Low; Class 1 - Very Low; Class 1 or 2 - Very Low or Low | No Monitoring | | | |
| 51 to 52 | Tvgb: Basalt of the Vya Group (Pliocene to Late Miocene); Qof: Older fan deposits (Pleistocene) | Class 1 - Very Low; Class 3 - Moderate | Monitor Qof areas | | | |
| 52 to 54 | Qoa: Older alluvium (Pleistocene) | Class 3 - Moderate | Monitor | | | |
| 54 to 55 | Qa: Alluvium (Holocene); Qoa: Older alluvium (Pleistocene); | Class 1 - Low; Class 3 - Moderate | Monitor Qoa areas | | | |
| 55 to 61 | Qf: Alluvial fan (Holocene) | Class 2 - Low | No Monitoring | | | |

| | Sierra County | | | | |
|---------------------------------|-----------------------------------------------------------------|-----------------------------|------------------------------|--|--|
| Mile Post (Sierra County) | Geologic Formation and Map Symbol | PFYC Sensitivity | Monitoring Recommendation | | |
| 0 to 3 | Ps: Fluvial and lacustrine shale, sandstone, and ash (Pliocene) | Class U - Unknown Potential | Monitor | | |



APPENDIX C

Public Land Survey System Data

| Quarter-Quarter / | Section | Township | Range | Land Ownership |
|-------------------|--------------|----------|-------|-----------------------|
| Government Lot | | | | |
| SESW, SWSE, SESE, | Sec.01 | T21N | R17E | Undetermined |
| NWSW, NESW, | | | | |
| NWSE, SWNW, | | | | |
| SENW, NWNW | | | | |
| SENE, NWNE, NENE | Sec.12 | | | |
| SESW, SWSE, NWSW, | Sec.18 | | R18E | Undetermined, |
| NESW, SENW, | | | | Private |
| SWNW, NWNW | | | | |
| SWNE, SENE, | Sec.19 | - | | |
| NENW, NWNE, | 500.17 | | | |
| NENE | | | | |
| SESE, NWSE, NESE, | Sec.02 | T22N | R17E | Undetermined, DOI |
| SWNE, SENE, | 366.02 | 1221 | KI/E | ondetermined, DOI |
| | | | | |
| NWNE, NENE | 0 11 | _ | | |
| SESE, NESE, SWNE, | Sec.11 | | | |
| SENE, NWNE, NENE | 2 | | | |
| SESE, NESE, SENE, | Sec.14 | | | |
| NENE | | | | |
| SESE, NESE, SENE, | Sec.23 | | | |
| NENE | | | | |
| SESE, NESE, SENE, | Sec.26 | | | |
| NENE | | | | |
| SESE, NESE, SENE, | Sec.35 | | | |
| NENE | | | | |
| SWSW, NWSW, | Sec.36 | - | | |
| SWNW | 500.50 | | | |
| NWSW, SENW, | Sec.01 | T23N | R17E | Undetermined, DOI |
| SWNW, NENW, | 366.01 | 1231 | KI/E | Olidetellillited, DOI |
| NWNW | | | | |
| | S 0 2 | _ | | |
| SESE, NESE | Sec.02 | | | |
| SWSE, NWSE, SWNE, | Sec.11 | | | |
| NENE, NWNE | | | | |
| SWSE, NWSE, SWNE, | Sec.14 | | | |
| NWNE | | | | |
| SESE, NWSE, NESE, | Sec.23 | | | |
| SWNE, SENE, NWNE | | | | |
| SWSW, NWSW | Sec.25 | | | |
| SESE, NESE, SENE, | Sec.26 | | | |
| NENE | | | | |
| SESE, NESE, SENE, | Sec.35 | | | |
| NENE | | | | |
| SWNW, NWNW | Sec.36 | 7 | | |
| SESE, SESE, NWSE, | Sec.02 | T24N | 1 | Undetermined, |
| NESW, SWNE, SENW, | | | | DOI, State |
| SWNW, NENW, | | | | |
| NWNW | | | | |
| NENE | Sec.11 | | | |
| NWNW, SWNW, | | | | |
| | Sec.12 | | | |
| SENW, NESW, NWSE, | | | | |
| SESW, SWSE | 6 42 | _ | | |
| SESE, SWSE, NESE, | Sec.13 | | | |
| NWSE, SENE, SWNE, | | | | |
| NWNE | | _ | | |
| SESE, NESE, SENE, | Sec.24 | | | |
| NENE, NWNE | | | | |
| SESE | Sec.25 | | | |
| SWSE, SESW, NESE, | Sec.36 | | | |
| NWSE, SENE, SWNE, | | | | |
| | | | | 1 |
| NENE | | | | |

| Not Recorded | Sec.31 | | | |
|----------------------------------|---------|-----------------------------------------|------|---------------------|
| SENE, NWNE, NENE | Sec.01 | T25N | R16E | Undetermined |
| SESW, SWSE, NWSW, | Sec.06 | 1231 | R17E | Undetermined |
| NESW, SWNW | | | | ondetermined |
| SESE, NESE, SWNE, | Sec.07 | | | |
| SENE, NENW, | | | | |
| NWNE | | | | |
| SWSW, NWSW | Sec.08 | | | |
| SWSE, SESW, SWSW, | Sec.17 | | | |
| NWSW, SWNW, | | | | |
| NWNW | | | | |
| NENE | Sec.18 | | | |
| SENE, NWNE, NENE | Sec.20 | | | |
| SWSW, SESW, NWSW, NESW, SWNW | Sec.21 | | | |
| SWSW, SESW, NWSW | Sec.27 | | | |
| NESE, SENE, SWNE, | Sec.28 | | | |
| NENW, NWNE | | | | |
| SESE, NWSE, NESE, | Sec.34 | | | |
| SENW, SWNE, | | | | |
| NWNW, NENW | | | | |
| SWSW | Sec.35 | | | |
| SWSE, SESW, SWSW, NWSW | Sec.02 | T26N | R15E | Undetermined, State |
| NESE, NWSE, SWNE, | Sec.03 | | | |
| SENW, SWNW, | | | | |
| NWNW | | | | |
| NENE, NWNE | Sec.04 | | | |
| SENE, NENE, | Sec.11 | | | |
| NWNE, NENW | | | | |
| SESE, SWSE, NWSE, | Sec.12 | | | |
| NESW, NWSW, | | | | |
| SWNW | | | | |
| NENESESE, SWSE, | Sec.13 | | | |
| SESW, NESW, NWSW, | | | | |
| SWNW | | | | |
| SWSW | Sec.07 | | R16E | Undetermined, State |
| SESE, SWSE, SESW, | Sec.17 | | | |
| NESW, NWSW, | | | | |
| SWNW | | | | |
| NESE, SENE, SWNE, | Sec.18 | | | |
| SENW, NWNE, | | | | |
| NENW, NWNW | | | | |
| NENE | Sec.20 | | | |
| NESE, NWSE, SENE, | Sec.21 | | | |
| SWNE, SWNW, | | | | |
| NENW, NWNW, | | | | |
| SWSE | 6 22 | | | |
| SWSE, SESW, SWSW, | Sec.22 | | | |
| NWSW | S == 26 | | | |
| SESW, SWSW, NESW, | Sec.26 | | | |
| NWSW, SWNW | Sec 27 | | | |
| SENE, NENE, NWNE | Sec.27 | | | |
| NESE, SWNE, SENE, NWNE, NENW | Sec.35 | | | |
| | Sec.36 | ——————————————————————————————————————— | | |
| SWSW, NWSW SWSW, NWSW | | T27N | R14E | Undetermined |
| SESE, NESE, SWNE, | Sec.05 | 1 Z / 1N | K14E | Undetermined |
| SESE, NESE, SWNE, SENE, NENW, | Sec.06 | | | |
| SEINE, INEINW, NWNE | | | | |
| IN WINLS | | | | |

| | | | 1 | · |
|----------------------------|------------------|------|------|---------------------|
| SESE, NWSE, NESE, | Sec.08 | | | |
| SENW, SWNE, | | | | |
| NWNW, NENW | | | | |
| SWSW | Sec.09 | 1 | | |
| SESE, SWSE, NWSE, | Sec.16 | 1 | | |
| NESW, SWNE, SENW, | | | | |
| SWNW, NENW, | | | | |
| | | | | |
| NWNW | S 21 | 4 | | |
| NENE | Sec.21 | 4 | | |
| SESE, SWSE, NWSE, | Sec.22 | | | |
| NESW, SENW, | | | | |
| SWNW, NWNW | | 4 | | |
| SESE, SWSE, SESW, | Sec.25 | | | |
| NWSE, NESW, NWSW | | | | |
| NESE, NWSE, SENE, | Sec.26 | 1 | | |
| SWNE, SENW, | | | | |
| SWNW, NENW, | | | | |
| NWNW | | | | |
| NENE | Sec.27 | 1 | | |
| SESW, SWSW | Sec.30 | 1 | R15E | Undetermined |
| SENE, NENE, | Sec.31 | 4 | | Chaetermineu |
| | 5.0.51 | | | |
| NWNE, NENW, | | | | |
| NWNW | 6 22 | - | | |
| NESE, NWSE, SENE, | Sec.32 | | | |
| SWNE, SENW, | | | | |
| SWNW, NWNW | | 4 | | |
| SESE, SWSE, SESW, | Sec.33 | | | |
| SWSW, NESW, NWSW | | | | |
| SWSW, SESW, SWSE, | Sec.01 | T28N | R13E | Undetermined |
| SESE, NWSW, NESW, | | | | |
| NWSE, NESE | | | | |
| SWSE, SESE, NESE | Sec.02 | 1 | | |
| SWSE, SESE, NWSE, | Sec.11 | 1 | | |
| NESE, SWNE, SENE, | | | | |
| NWNE, NENE | | | | |
| SWSW, SESW, NWSW, | Sec.14 | - | | |
| | 0.0.17 | | | |
| NESW, SWNW, | | | | |
| SENW, SWNE, | | | | |
| NWNE, NENE | 0.00 | 4 | | |
| SESE, NESE, NWSE, | Sec.23 | | | |
| SWNE, NENW, | | | | |
| NWNE | | 4 | | |
| SWSW | Sec.24 | 1 | | |
| SESW, SWSE, NESW, | Sec.25 | | | |
| NWSE, SWNW, | | | | |
| SENW, NWNW | | | | |
| NESE, SENE, NWNE, | Sec.36 | 1 | | |
| NENE | | | | |
| NESW, NWSW, | Sec.05 | 1 | R14E | Undetermined, State |
| SWNE, SENW, | | | | - naccommed, otate |
| SWNW, NENE, | | | | |
| NWNE | | | | |
| SWSE, SESW, SWSW, | Sec.06 | 1 | | |
| NESE, NWSE, NESW, | JUL.00 | | | |
| | | | | |
| NWSW | 6 21 | 4 | | |
| | | 1 | | |
| SWSW, SESW, NWSW, | Sec.31 | | | |
| SWNW | | | | |
| SWNW SWSE, SESE | Sec.10 | T29N | | Undetermined |
| SWNW SWSE, SESE SWSW | | T29N | | Undetermined |
| SWNW SWSE, SESE | Sec.10 | T29N | | Undetermined |
| SWNW SWSE, SESE SWSW | Sec.10 Sec.11 | T29N | | Undetermined |

| NWNE, NENW, | | | | |
|-------------------|------------------|-----------------------------------------|------|-------------------|
| NWNW | 2 11 | | | |
| SENE, NWNW, | Sec.14 | | | |
| NENW, NWNE, | | | | |
| NENE | | | | |
| SWNW, NWNW, | Sec.15 | | | |
| NENW, NWNE | | | | |
| SWSW, SESW, SWSE, | Sec.16 | | | |
| SESE, NESE, SENE | | | | |
| SWSE, SESE, SESW | Sec.17 | | | |
| SESE, SWSE, NWSE, | Sec.20 | | | |
| SENE, SWNE, | 000.20 | | | |
| NWNE, NENE | | | | |
| NENW, NWNW, | Sec.21 | | | |
| NWNE | 500.21 | | | |
| | S = = 2 0 | | | |
| SESE, SWSE, NWSE, | Sec.29 | | | |
| SWNE, NWNE | 0.00 | | | |
| SESE, NESE, NWSE, | Sec.32 | | | |
| SENE, SWNE, NENE, | | | | |
| NWNE | | | | |
| SESW, SWSE, SESE, | Sec.04 | | R15E | Undetermined, DOI |
| NWSE, NESE, SENE, | | | | |
| NENE | | | | |
| SWSE, SESE, NESE, | Sec.08 | | | |
| NWSE, SWNE, SENE, | | | | |
| NENE | | | | |
| NENW, NWNW | Sec.09 | | | |
| SWNW, SENW, | Sec.17 | | | |
| SWNE, NWNW, | | | | |
| NENW, NWNE, | | | | |
| NENE | | | | |
| SWNW, SENW, | Sec.18 | | | |
| SWNE, SENE, | 500.10 | | | |
| NWNW, NENW, | | | | |
| | | | | |
| NWNE, NENE | 0.02 | 7720N I | 4 | |
| SWSE, SESE, NWSE, | Sec.03 | T30N | | Undetermined, DOI |
| NESE, SENE, NENE | 0 | | | |
| SESW, SWSE, NWSE, | Sec.10 | | | |
| SWNE, NWNE | | | | |
| SESW, NESW, SENW, | Sec.15 | | | |
| SWNE, NENW, | | | | |
| NWNE | | | | |
| SESW, NESW, SENW, | Sec.22 | | | |
| NENW | | | | |
| SWSW, SESW, NWSW, | Sec.27 | | | |
| NESW, SWNW, | | | | |
| SENW, NENW | | | | |
| SESE, NESE | Sec.33 | | | |
| SWSW, NWSW, | Sec.34 | — | | |
| SWNW, NWNW | | | | |
| SESW, SWSW, NESW, | Sec.02 | T31N | 1 | Undetermined, |
| NWSW, SENW, | 00000 | 1.511 | | State, DOI |
| SWNW, NENW | | | | 5 |
| SESE | Sec.10 | — | | |
| SWSW, NWSW, | | | | |
| | Sec.11 | | | |
| SWNW, NWNW | C 14 | ——————————————————————————————————————— | | |
| NWNW | Sec.14 | — | | |
| SESE, NESE, SENE, | Sec.15 | | | |
| NENE | | | | |
| SWSE, NESE, NWSE, | Sec.22 | | | |
| SWNE, SENE, | | | | |
| NWNE, NENE | | | | |
| | | • | | |

| | | 1 | | ſ |
|---------------------------|--------|------|-----------------------------------------------------------------------------------------------------------------|-----------------------------------------|
| SWSE, SESW, NWSE, | Sec.27 | | | |
| NESW, SWNE, | | | | |
| NWNE | | | | |
| SESW, NESW, SENW, | Sec.34 | | | |
| NWNE, NENW | | | | |
| SWSW | Sec.03 | T32N | R15E | Undetermined, DOI |
| SESE, NESE, NWSE, | Sec.04 | | intella | 011111111111111111111111111111111111111 |
| | 360.04 | | | |
| SWNE, NWNE, | | | | |
| NENW | | 4 | | |
| NENE | Sec.09 | _ | | |
| SESE, SWSE, NESW, | Sec.10 | | | |
| NWSE, NESE, SWNW, | | | | |
| SENW, SWNE, | | | | |
| NWNW, NENW | | | | |
| SWSW | Sec.11 | 1 | | |
| SESW, SWSW, NESW, | Sec.14 | - | | |
| NWSW, SWNW, | 500011 | | | |
| NWNW | | | | |
| | S 15 | | | |
| NENE | Sec.15 | 4 | | |
| SWSE, NWSE, NESW, | Sec.23 | | | |
| SWNE, SENW, | | 1 | | |
| NENW | | | | |
| SESW, SWSE, NESW, | Sec.26 | | | |
| NWSE, SENW, SWNE, | | | | |
| NWNE | | | | |
| SESW, NESW, SENW, | Sec.35 | 1 | | |
| NENW, NWNE | 500.55 | | | |
| SENE | Sec.01 | T33N | R14E | DOI |
| | | 1331 | R14E R15E | Undetermined, DOI |
| SESW, NESW, NWSW, | Sec.06 | | KIJE | Undetermined, DOI |
| SWNW, NWNW | | 4 | | |
| SESE, NESE, NWSE, | Sec.07 | | | |
| SENE, SWNE, | | | | |
| NENW, NWNE | | | | |
| SWSW | Sec.08 | | | |
| SESW, NESW, SENW, | Sec.17 | 7 | | |
| SWNW, NWNW | | | | |
| NENE | Sec.18 | 1 | | |
| SESE, SWSE, NWSE, | Sec.20 | 4 | | |
| SWNE, NWNE, | 366.20 | | | |
| NENW | | | | |
| | 6 29 | 4 | | |
| SWSW, NWSW, | Sec.28 | | | |
| SWNW | | 4 | | |
| NESE, SENE, NENE | Sec.29 | 1 | | |
| SWSE, NESW, SWNW, | Sec.33 | | | |
| SENW, NWNW | | | | |
| SWSE, SESW, NESW, | Sec.05 | T34N | R14E | Undetermined, DOI |
| NWSW, SWNW | | | | |
| SENE, NENE, | Sec.06 | 1 | | |
| NENW, NWNE | | 1 | | |
| SENE, NENE, NWNE | Sec.08 | 4 | | |
| SESE, SWSE, NWSE, | | 4 | | |
| | Sec.09 | | | |
| NESW, SENW, | | 1 | | |
| SWNW, NWNW | | 4 | | |
| SESW, SWSE, SESE, | Sec.15 | | | |
| NESW, NWSE, | | | | |
| SWNW, SENW, | | | | |
| NWNW | | | | |
| | Sec.16 | 7 | | |
| NENE | | | | 1 |
| NENE NENE | | | | |
| NENE | Sec.22 | - | | |
| NENE SESW, SWSE, NESW, | | - | | |
| NENE | Sec.22 | - | | |

| SWSW, NWSWSec.25NESE, SWNE, SENE, NWNE, NENESec.26SWSE, NESW, NWSE, SENW, NWNW, NENWSec.36SWSE, SESWSec.10SWSE, SESWSec.14SESE, NESE, SENE, SWNE, NWNE, NENWSec.15SWNE, NWNE, NENWSec.23SWSE, SESW, NWSE, SENW, SESE, SENW,Sec.23 | Undetermined, DOI |
|--------------------------------------------------------------------------------------------------------------------------------------------------------------------------------------------------------------------------------------------------------------------------------------------------------------------------------------------------------------------------------------------------------------------------------------------------------------------------------------------------------------------------------------------------------------------------------------------------------------------------------------------------------------------------------------------------------------------------------------------------------------------------------------------------------------------------------------------------------------------------------------------------------------------------------------------------------------------------------------------------------------------------------------------------------------------------------------------------------------------------------------------------------------------------------------------------------------------------------------------------------------------------------------------------------------------------------------------------------------------------------------------------------------------------------------------------------------------------------------------------------------------------------------------------------------------------------------------------------------------------------------------------------------------------------------------------------------------------------------------------------------------------------------------------------------------------------------------------------------------------------------------------------------------------------------------------------------------------------------------------------------------------------------------------------------------------------------------------------------------------------|-------------------|
| NWNE, NENESWSE, NESW, NWSE, SENW, NWNW, NENWSec.36SWSE, SESWSec.10SWSE, SESWSec.14SESE, NESE, SENE, SWNE, NWNE, NENWSec.15SWSE, SESW, NWSE, SWSE, SESW, NWSE, SWSE, SESW, NWSE, SEC.23T35N | Undetermined, DOI |
| SENW, NWNW, NENWT35NSWSE, SESWSec.10SWSWSec.14SESE, NESE, SENE, SWNE, NWNE, NENWSec.15SWSE, SESW, NWSE, SWSE, SESW, NWSE, SEC.23Sec.23 | Undetermined, DOI |
| NENWSec.10T35NR13ESWSW, SESW, Sec.14SESE, NESE, SENE, SWNE, NWNE, NENWSec.15Sec.14SWSE, SESW, NWSE, SWSE, SESW, NWSE, SESW, NWSE, Sec.23Sec.23Sec.23 | Undetermined, DOI |
| SWSE, SESWSec.10T35NR13ESWSWSec.14SESE, NESE, SENE, SWNE, NWNE, NENWSec.15Sec.15SWSE, SESW, NWSE,Sec.23Sec.23Sec.23 | Undetermined, DOI |
| SWSWSec.14SESE, NESE, SENE, SWNE, NWNE, NENWSec.15SWSE, SESW, NWSE, SWSE, SESW, NWSE, Sec.23Sec.23 | Undetermined, DOI |
| SESE, NESE, SENE, SWNE, NWNE, NENWSec.15SWSE, SESW, NWSE,Sec.23 | |
| SWNE, NWNE, NENW SWSE, SESW, NWSE, Sec.23 | |
| NENW SWSE, SESW, NWSE, Sec.23 | |
| SWSE, SESW, NWSE, Sec.23 | |
| | |
| | |
| SWNW, NWNW | |
| SWSE, NWSW, NESW, Sec.25 | |
| SWNW | |
| SENE, NENE, NWNE Sec.26 | |
| SENE, NWNE, NENE Sec.36 | |
| SESW, SWSE, NWSW, Sec.31 R14E | Undetermined |
| NESW, SWNW | |
| SESE, SWSE, NESE, Sec.05 T36N R13E | Undetermined |
| NWSE, SENE, NENE | |
| SWSE, SESW, NWSE, Sec.08 | |
| SWNE, NWNE | |
| SESW, SWSW, NESW, Sec.17 | |
| SENW, NENW, | |
| NWNE SESE, SWSE Sec.19 | |
| SWSW, NWSW, Sec.20 | |
| SWSW, NWSW, SC.20 SWNW, NENW, | |
| NWNW | |
| SESW, NESW, NWSW, Sec.29 | |
| SWNW, NWNW | |
| NENE Sec.30 | |
| SESE, NESE, NWSE, Sec.32 | |
| SENE, NWNE, | |
| NENW | |
| SWSW Sec.33 | |
| SWSW, NWSW, Sec.03 T37N | Undetermined |
| SWNW, NENW, NWNW | |
| SESE, NESE, SENE Sec.09 | |
| NWSW, SWNW, Sec.10 | |
| NWNW SKINK, SCI.IO | |
| SESW, NWSE, SENE, Sec.16 | |
| SWNE, NENE, | |
| NWNE | |
| SESW, SWSW, NESW, Sec.21 | |
| SENW, NWNE, | |
| NENW Company Discourse of the company of the compan | |
| SWSW, NWSW, Sec.28 | |
| SWNW, NWNW, NENW | |
| SESE, NESE, SENE, Sec.32 | |
| NENE SEC.52 | |
| SWNW, NWNW Sec.33 | |
| SWSW, NESW, Sec.05 T38N | Undetermined, DOI |
| NWSW, SENW | |
| SWSW, SESW, NWSW, Sec.08 | |
| SWNW, NWNW | |
| SWSW Sec.16 | |

| | 1 | | 1 | |
|-------------------|----------|------|------|-------------------|
| SESE, NWSE, NESE, | Sec.17 | | | |
| SENW, SWNE, | | | | |
| NENW | | | | |
| SWSE, NESW, NWSE, | Sec.21 | | | |
| SENW, NENW, | 000121 | | | |
| | | | | |
| NWNW | | | | |
| SWSW, NWSW | Sec.27 | | | |
| SESE, NESE, SENE, | Sec.28 | | | |
| NWNE, NENE | | | | |
| SESW, SWSW, NWSW, | S = = 24 | - | | |
| | Sec.34 | | | |
| SWNW, NWNW | | | | |
| SWNW, NENW, | Sec.05 | T39N | | Undetermined, DOI |
| SESW, SWSE, NESW, | | | | |
| NWSE, SENW, SWNE, | | | | |
| NENW, NWNE | | | | |
| | 000 | - | | |
| SESW, SWSE, NESW, | Sec.08 | | | |
| NWSE, SENW, SWNE, | | | | |
| NENW, NWNE | | | | |
| SESW, SWSE, NESW, | Sec.17 | | | |
| NWSE, SENW, SWNE, | 000017 | | | |
| | | | | |
| NENW, NWNE | | | | |
| SESW, NESW, SENW, | Sec.20 | | | |
| NENW | | | | |
| SESW, NESW, SENW, | Sec.29 | 1 | | |
| NENW | 500.27 | | | |
| | | - | | |
| SESW, NESW, SENW, | Sec.32 | | | |
| NENW | | | | |
| SWNW, NENW, | Sec.05 | T40N | | Undetermined, DOI |
| SESW, SWSE, NESW, | | | | , |
| NWSE, SENW, SWNE, | | | | |
| | | | | |
| NENW, NWNE | | | | |
| SESW, SWSE, NESW, | Sec.08 | | | |
| NWSE, SENW, SWNE, | | | | |
| NENW, NWNE | | | | |
| SESW, SWSE, NESW, | Sec.17 | - | | |
| | 360.17 | | | |
| NWSE, SENW, SWNE, | | | | |
| NENW, NWNE | | | | |
| SESW, NESW, SENW, | Sec.20 | | | |
| NENW | | | | |
| SESW, NESW, SENW, | Sec.29 | - | | |
| | Sec.29 | | | |
| NENW | l | 4 | | |
| SESW, NESW, SENW, | Sec.32 | | | |
| NENW | | | | |
| SWSW, SESW, NWSW, | Sec.05 | T41N | R12E | Undetermined, DOI |
| NESW, SWNW, | | | | |
| | | | | |
| NWNW | | 4 | | |
| SESW, NESW, SENW, | Sec.08 | | | |
| NWNW, NENW | | | | |
| SESW, NESW, SENW, | Sec.17 | 1 | | |
| NENW | | | | |
| | 6 20 | 4 | | |
| SESW, SWSE, NESW, | Sec.20 | | | |
| NWSE, SENW, SWNE, | | | | |
| NENW | | | | |
| SWSE, NESW, NWSE, | Sec.29 | 1 | | |
| SENW, SWNE, | | | | |
| | | | | |
| NENW, NWNE | ļ | 4 | | |
| SWSE, NESW, NWSE, | Sec.32 | | | |
| SENW, SWNE, | | | | |
| NENW, NWNE, | | | | |
| | | | | |
| SESW | | 4 | 2402 | ** * * * * |
| SWSW, NWSW, | Sec.01 | | R13E | Undetermined |
| | 1 | 1 | 1 | |
| SWNW, NWNW | | | | |

| | 1 | | 1 | 1 |
|-------------------|---------|------|------|-------------------|
| SESE, NESE, SENE, | Sec.02 | | | |
| NENE | | | | |
| NENE | Sec.11 | | | |
| SWSW, NWSW, | Sec.12 | | | |
| SWNW, NWNW | | | | |
| SWSW, NWSW, | Sec.13 | - | | |
| SWNW, NWNW, | 366.15 | | | |
| | | | | |
| NENW | 0.01 | | | |
| SWSW, SESW, NWSW, | Sec.24 | | | |
| NESW, SWNW, | | | | |
| NWNW | | | | |
| SESE, NWSE, NESE, | Sec.25 | | | |
| SENW, SWNE, | | | | |
| NENW | | | | |
| SWSW | Sec.30 | T42N | 7 | Undetermined |
| SWSE, NESW, NWSE, | Sec.31 | _ | | |
| SENW, NWNW, | 000001 | | | |
| NENW | | | | |
| | Sec. 01 | | R12E | Undetermined, DOI |
| SESE | Sec.01 | | K12E | onuclemmed, DOI |
| L7, SESW | Sec.06 | _ | | |
| L1, NENW | Sec.07 | | | |
| SESE, SENW | Sec.11 | | | |
| SWSW, SESW, NESW, | Sec.12 | | | |
| NWSW, SENW, | | | | |
| SWNW, NENE, | | | | |
| NWNE, NENW | | | | |
| SWSW, NWSW, | Sec.13 | _ | | |
| SWNW, SENW, | 000110 | | | |
| NWNW, NENW | | | | |
| SESE, NESE | Sec.14 | | | |
| | | _ | | |
| SWSE, SESE, NWSE, | Sec.23 | | | |
| NESE, SENE, NENE | 0.04 | | | |
| NWNW | Sec.24 | | | |
| SESE, NWSE, NESE, | Sec.26 | | | |
| SWNE, SENE, | | | | |
| NWNE, NENE | | | | |
| SESE, NESE, SENE, | Sec.35 | | | |
| NENE | | | | |
| NWNW | Sec.04 | | R13E | Undetermined |
| NWSW, SENE, SWNE, | Sec.05 | | | |
| SENW, SWNW, | | | | |
| NENE, NWNE | | | | |
| SWSW, SESW, SWSE, | Sec.06 | | | |
| NWSE, NESE | | | | |
| NWNW | Sec.07 | | | |
| SWSW, NWSW, | Sec.01 | T43N | 1 | Undetermined, DOI |
| NESW, SENW, | | | | , - |
| SWNW, NENW, | | | | |
| NWNW | | | | |
| SESE | Sec.02 | | | |
| SWSE, NWSE, SWNE, | Sec.11 | | | |
| NENE, NWNE | 000.11 | | | |
| SESW, SWSW, NESW, | Sec 14 | | | |
| | Sec.14 | | | |
| SWNE, SENW, | | | | |
| NWNE | | _ | | |
| SWSE, SESE, NWSE, | Sec.22 | | | |
| NESE, SENE, NENE | | | | |
| SWNW, NWNW | Sec.23 | | | |
| SWSW, NWSW, | Sec.27 | | | |
| NESW, SWNW, | | | | |
| SENW, NENW, | | | | |
| NWNE | | | | |
| | 1 | | 1 | |

| SESE | Sec.28 | | | |
|---------------------------|------------------|---------|------|---------------------|
| SESE SESW, SWSW, NWSE, | Sec.33 | | | |
| NESW, SENE, SWNE, | | | | |
| NENE, NWNE | | | | |
| SWSE, SESE, NESE, | Sec.25 | T44N | | Undetermined, State |
| SENE | | | | , |
| SWSE, SESW, NWSE, | Sec.36 | | | |
| NESW, SENW, SWNE, | 000100 | | | |
| NWNE, NENE | | | | |
| SESW, NESW, NWSE, | Sec.05 | | R14E | Undetermined |
| SWNE, NWNE | 000100 | | | Children |
| SESE | Sec.07 | | | |
| SWSW, NWSW, | Sec.08 | | | |
| SWNW, SENW, | 500.00 | | | |
| NWNW, NENW | | | | |
| SWSE, NWSE, NESE, | Sec.18 | | | |
| SWNE, SENE, NENE | 500.10 | | | |
| SWSW, SESW, NWSW, | Sec.19 | | | |
| NESW, SENW, | 500.17 | | | |
| NENW, NWNE | | | | |
| SWNW, NWNW | Sec.30 | | | |
| SWSE, SESE, NWSE, | Sec.05 | T45N | — | Undetermined, DOI |
| NESE, SENE, NENE | 000.00 | 1 751 1 | | |
| SWSE, SESE, NWSE, | Sec.08 | | | |
| NESE, SWNE, SENE, | 000.00 | | | |
| NWNE, NENE | | | | |
| SWSE, SESE, NWSE, | Sec.17 | | | |
| NESE, SWNE, | 500.17 | | | |
| NWNE, NENE | | | | |
| SWSE, SESE, NWSE, | Sec.20 | | | |
| NESE, SWNE, SENE, | 500.20 | | | |
| NWNE, NENE | | | | |
| SWSE, SESE, NWSE, | Sec.29 | | | |
| NESE, SWNE, SENE, | 500.27 | | | |
| NWNE, NENE | | | | |
| SWSE, NWSE, SWNE, | Sec.32 | | | |
| NWNE, NENE | 500.52 | | | |
| NWNW | Sec.03 | T46N | | Undetermined, |
| SWSE, SESE, NWSE, | Sec.04 | 1101 | | USDA, DOI |
| NESE, SENE, NENE | 500.04 | | | 0001,001 |
| SWSE, NWSE, SWNE, | Sec.09 | | | |
| NWNE | 000.07 | | | |
| SWSW, NWSW | Sec.15 | | | |
| SESE, NESE, SENE, | Sec.16 | | | |
| NWNE, NENE | 500.10 | | | |
| SWSE, NWSE, NESE, | Sec.21 | | | |
| SENE, NENE | 000.21 | | | |
| NWNW | Sec.22 | | | |
| SWSW, NESW, | Sec.22 Sec.28 | | | |
| NWSW, SENW, | 500.20 | | | |
| SWNW, NENW, | | | | |
| NWNE | | | | |
| SESE, NESE, SENE | Sec 32 | | | |
| | Sec.32 | | | |
| SWNW, NWNW | Sec.33 | TATN | | Lindotomia - 1 |
| NWNW | Sec.01 | T47N | | Undetermined |
| SWSE, SESE, NESE, | Sec.02 | | | |
| SENE, NENE | C 11 | | | |
| SESW, NESW, NWSE, | Sec.11 | | | |
| SWNE, NWNE | 0.11 | | | |
| SWSW, NWSW, | Sec.14 | | | |
| SWNW, SENW, | | | | |
| NENW | | | | |

| SESE | Sec.15 | | |
|-------------------|--------|------|--------------|
| SESE, SWSE, NESE, | Sec.22 | | |
| NWSE, SENE, NENE | | | |
| NWNW | Sec.23 | | |
| SESW, NWSE, NESW, | Sec.27 | | |
| SWNE, SENW, | | | |
| NWNE | | | |
| SWSW, NESW, | Sec.34 | | |
| NWSW, SENW, | | | |
| SWNW, NENW | | | |
| SWSE, SESE, NESE, | Sec.24 | T48N | Undetermined |
| SENE | | | |
| SESW, SWSE, NESW, | Sec.25 | | |
| NWSE, SWNE, | | | |
| NWNE, NENE | | | |
| SWSW, NWSW, | Sec.36 | | |
| NESW, SWNW, | | | |
| SENW, NENW | | | |



APPENDIX D

Society of Vertebrate Paleontology Guidelines



Standard Procedures for the Assessment and Mitigation of Adverse Impacts to Paleontological Resources

Society of Vertebrate Paleontology Impact Mitigation Guidelines Revision Committee

Abstract

Fossils are nonrenewable paleontological resources that are subject to impacts from land development. Procedures are presented for evaluating the potential for impacts of a proposed action on paleontological resources and for mitigating those impacts. Impact mitigation includes pre-project survey and salvage, monitoring and screen washing during excavation to salvage fossils, conservation and inventory, and final reports and specimen curation. The objective of these procedures is to offer standard methods for assessing potential impacts to fossils and mitigating these impacts.

Introduction

Fossils are nonrenewable paleontological resources that are afforded protection by federal, state, and local environmental laws and regulations. The Paleontological Resources Preservation Act (PRPA) of 2009 calls for uniform policies and standards that apply to fossils on all federal public lands. All federal land management agencies are required to develop regulations that satisfy the stipulations of the PRPA. Section 6302 of the PRPA mandates that federal agencies "shall manage and protect paleontological resources on Federal land using scientific principles and expertise." Thus, federal agencies need the help of the professional paleontological community in the formulation and implementation of these PRPAmandated policies and regulations. The potential for destruction or degradation of paleontological resources on both public and private lands selected for development under the jurisdiction of various governmental planning agencies is recognized. The standard procedures below are intended to be applicable to both private and public lands under the jurisdiction of local, city, county, regional, state, and federal agencies. Protection of paleontological resources includes: (a) assessment of the potential for land to contain significant paleontological resources which could be directly or indirectly impacted, damaged, or destroyed by proposed development and (b) formulation and implementation of measures to mitigate these adverse impacts, including permanent preservation of the site and/or permanent preservation of salvaged fossils along with all contextual data in established institutions.

Assessment of the Paleontological Potential of Rock Units

Rock units are described as having (a) high, (b) undetermined, (c) low, or (d) no potential for containing significant paleontological resources.

High Potential

Rock units from which vertebrate or significant invertebrate, plant, or trace fossils have been recovered are considered to have a high potential for containing additional significant paleontological resources. Rocks units classified as having high potential for producing paleontological resources include, but are not limited to, sedimentary formations and some volcaniclastic formations (e. g., ashes or tephras), and some low-grade metamorphic rocks which contain significant paleontological resources anywhere within their geographical extent, and sedimentary rock units temporally or lithologically suitable for the preservation of fossils (e. g., middle Holocene and older, fine-grained fluvial sandstones, argillaceous

and carbonate-rich paleosols, cross-bedded point bar sandstones, fine-grained marine sandstones, etc.). Paleontological potential consists of both (a) the potential for yielding abundant or significant vertebrate fossils or for yielding a few significant fossils, large or small, vertebrate, invertebrate, plant, or trace fossils and (b) the importance of recovered evidence for new and significant taxonomic, phylogenetic, paleoecologic, taphonomic, biochronologic, or stratigraphic data. Rock units which contain potentially datable organic remains older than late Holocene, including deposits associated with animal nests or middens, and rock units which may contain new vertebrate deposits, traces, or trackways are also classified as having high potential.

Undetermined Potential

Rock units for which little information is available concerning their paleontological content, geologic age, and depositional environment are considered to have undetermined potential. Further study is necessary to determine if these rock units have high or low potential to contain significant paleontological resources. A field survey by a qualified professional paleontologist (see "<u>definitions</u>" section in this document) to specifically determine the paleontological resource potential of these rock units is required before a paleontological resource impact mitigation program can be developed. In cases where no subsurface data are available, paleontological potential can sometimes be determined by strategically located excavations into subsurface stratigraphy.

Low Potential

Reports in the paleontological literature or field surveys by a qualified professional paleontologist may allow determination that some rock units have low potential for yielding significant fossils. Such rock units will be poorly represented by fossil specimens in institutional collections, or based on general scientific consensus only preserve fossils in rare circumstances and the presence of fossils is the exception not the rule, e. g. basalt flows or Recent colluvium. Rock units with low potential typically will not require impact mitigation measures to protect fossils.

No Potential

Some rock units have no potential to contain significant paleontological resources, for instance highgrade metamorphic rocks (such as gneisses and schists) and plutonic igneous rocks (such as granites and diorites). Rock units with no potential require no protection nor impact mitigation measures relative to paleontological resources.

Discussion

It is extremely important to distinguish between archaeological and paleontological resources (see "<u>definitions</u>" section in this document) when discussing the paleontological potential of rock units. The boundaries of an archaeological resource site define the areal/geographic extent of an archaeological resource, which is generally independent from the rock unit on which it sits. However, paleontological sites indicate that the containing rock unit or formation is fossiliferous. Therefore, the limits of the entire rock unit, both areal and stratigraphic, define the extent of paleontological potential.

It is also important to ascertain if the paleontological resources are uniformly distributed throughout a rock unit or if they are confined as localized concentrations to specific members or facies. Using this information, paleontologists can develop maps which suggest areas that are likely to contain paleontological resources. These maps (Paleontological Resource Potential Maps) form the basis for preliminary planning decisions on which areas require a detailed paleontological resource impact assessment by a qualified professional paleontologist and which areas do not. Lead agency evaluation of a proposed project relative to such paleontological resource potential maps should trigger a "request for

opinion" from a qualified professional paleontologist, state paleontological clearing house, or an accredited institution with an established paleontological repository housing paleontological resources from the region of interest.

The determination of the paleontological resource potential of an area proposed for development is first founded on a review of pertinent geological and paleontological literature, geological maps, and on records in fossil locality databases of paleontological specimens deposited in institutions (e.g., museums and universities). This preliminary review may clearly indicate that particular rock units have known high potential. If the paleontological resource potential of a rock unit cannot be delimited from the literature search and specimen records, a field survey by a qualified professional paleontologist will be necessary to determine the fossiliferous potential and the distribution or concentrations of fossils within the extent of the rock units present in a specific project area. The field survey may need to extend outside the defined project limits to areas where the relevant rock units are better exposed. If the rock units in an area are determined to have a high potential for containing paleontological resources, a program to mitigate impacts to fossil resources must be developed. In areas containing rock units with high potential, a preconstruction survey (intensive reconnaissance) may be necessary to locate surface concentrations of fossils which might require salvage in advance of excavations to avoid delays to construction schedules.

Measures to Mitigate Adverse Impacts from Development

Measures for adequate protection or salvage of significant paleontological resources are applied to areas determined to contain rock units that have either a high or undetermined potential for containing significant fossils. The Paleontological Resource Preservation Act of 2009 establishes a uniform code for decision-making on all federal lands. Specific mitigation measures generally need not be developed for areas of low paleontological potential. Developers (public and private) and contractors should be made aware, however, that if there is not an on-site monitor it will be necessary to contact a qualified professional paleontologist if fossils are unearthed in the course of excavation. This contingency should be planned for in advance. In order to save time and project delays, in the advance planning phases of a project the developer should contact a qualified professional paleontologist and arrange for the salvage of any unanticipated fossils. The paleontologist will then salvage the fossils and assess the necessity for further mitigation measures, if applicable. Decisions regarding the intensity of the paleontological resource impact mitigation program will be made by the project paleontologist on the basis of the significance of the paleontological resources, and their biostratigraphic, biochronologic, paleoecologic, taphonomic, and taxonomic attributes, not on the ability of a project proponent to fund the paleontological resource impact mitigation program.

In areas determined to have high or undetermined potential for significant paleontological resources, an adequate program for mitigating the impact of development must include:

- 1. an intensive field survey and surface salvage prior to earth moving, if applicable;
- 2. monitoring by a qualified paleontological resource monitor (see "<u>definitions</u>" section in this document) of excavations in previously undisturbed rock units;
- 3. salvage of unearthed fossil remains and/or traces (e.g., tracks, trails, burrows, etc.);
- 4. screen washing to recover small specimens, if applicable;

- preparation of salvaged fossils to a point of being ready for curation (i. e., removal of enclosing matrix, stabilization and repair of specimens, and construction of reinforced support cradles where appropriate);
- 6. identification, cataloging, curation, and provision for repository storage of prepared fossil specimens; and
- 7. a final report of the finds and their significance.

All phases of mitigation must be supervised by a qualified professional paleontologist who maintains the necessary paleontological collecting permits and repository agreements. All field teams will be supervised by a paleontologist qualified to deal with the significant resources that might be encountered. The lead agency must assure compliance with the measures developed to mitigate impacts of excavation. To assure compliance at the start of the project, a statement that confirms the site's paleontological potential, confirms the repository agreement with an established public institution, and describes the program for impact mitigation, must be deposited with the lead agency and contractor(s) before any ground disturbance begins. In many cases, it will be necessary to conduct a salvage program prior to grading to prevent damage to known paleontological resources and to avoid delays to construction schedules. The impact mitigation program must include preparation, identification, cataloging, and curation of any salvaged specimens. All field notes, photographs, stratigraphic sections, and other data associated with the recovery of the specimens must be deposited with the institution receiving the specimens. Since it is not professionally acceptable to salvage specimens without preparation and curation of specimens and associated data, costs for this phase of the program must be included in the project budget. The mitigation program must be reviewed and accepted by the lead agency. If a mitigation program is initiated early during the course of project planning, construction delays due to paleontological salvage activities can be minimized or even completely avoided.

Standard Procedures

These standard procedures for paleontological resource impact assessment and mitigation are designed to apply to areas containing rock units with high, low, and undetermined paleontological resource potential.

Assessment before Construction Starts

An adequate preconstruction paleontological resource impact assessment is the key to developing an adequate paleontological resource impact mitigation program. Only a professional paleontologist is qualified to prepare a paleontological resource impact assessment. An adequate assessment of potential impacts typically includes all the following elements:

- 1. Literature Search—A review of the pertinent paleontological, geological, geotechnical, and environmental literature provides an information baseline for evaluating the extent of previous paleontological work in an area. Such a review also provides a fundamental basis for formulating mitigation plans and for understanding the significance of paleontological resources. The preconstruction assessment should also include examination of geotechnical reports, borehole logs, and geologic cross sections to address whether project excavations will impact rock units with high potential.
- 2. Records Search—A review of institutional localities and specimen records provides a means for determining the extent of previous fieldwork and fossil recovery in, and adjacent to, an area of interest. This task can be accomplished either by sending a written request for information to the relevant institution(s) or visiting the institution to review the records directly. A simple, online search of an institution's records is often incomplete and inadequate for determining the number and extent of known fossil localities in an area.
- 3. Consultation with Others—The preconstruction assessment should include consultation with geologists and paleontologists knowledgeable about the paleontological resource potential of rock units present in the vicinity of the proposed project.
- 4. Field Survey—The assessment should include a field survey by a qualified professional paleontologist and approved staff, as needed, to determine the paleontological potential of each rock unit, to re-examine any known fossil localities on or near the project, to search for unknown fossil localities, and to delimit the specific boundaries of rock units within the project area.
- 5. Reports—A paleontological resource impact assessment report and a project-specific paleontological resource impact mitigation program should be prepared based upon data gathered during the assessment.
- Agency Confirmation—Prior to ground disturbance, the lead agency should review the paleontological resource impact assessment and proposed mitigation program to determine the adequacy of the proposed program.
- 7. Repository Agreement—The project paleontologist should have a repository agreement arranged prior to the start of earth-moving for the project.
- 8. Pre-excavation meetings—The project paleontologist should hold pre-excavation meetings with representatives of the lead agency, the developer or project proponent, and contractors to

explain the importance of fossils, the laws protecting fossils, the need for mitigation, the types of fossils that might be discovered during excavation work, and the procedures that should be followed if fossils are discovered. Defining the process of salvaging fossils will reduce project delays.

Paleontological Resource Mitigation Plan

Prior to any ground disturbance at the project site, a paleontological resource mitigation plan should be prepared by a qualified professional paleontologist, who then will implement the plan as the project paleontologist, program supervisor, and principal investigator. The paleontological resource mitigation plan establishes the ground rules for the entire paleontological resource mitigation program. Excavations at the project site may reveal conditions unanticipated when the paleontological resource mitigation plan was prepared. These conditions may require additional tasks not described in the previously prepared project impact mitigation plan. The project paleontologist should be the person who makes these project-specific modifications to the paleontological resource mitigation program in consultation with representatives of the lead agency and project proponent.

Adequate Monitoring

For excavations in rock units of known high potential, the project paleontologist or paleontological monitor will need to be present initially during 100% of the earth-moving activities. After 50% of excavations are complete in either an area or rock unit and no fossils of any kind have been discovered, the level of monitoring can be reduced or suspended entirely at the project paleontologist's discretion. For excavations in rock units with high or undetermined potential, it is never acceptable to have excavation monitoring done by construction workers, engineers, or persons who are not qualified paleontological resource monitors (see "definitions" section below). For excavations in rock units determined by a qualified professional paleontologist to have low potential, non-paleontologists may monitor for fossils. If potential paleontological resources are discovered during excavations in a rock unit with low potential, all ground disturbance in the vicinity of the find should stop immediately until a qualified professional paleontologist can assess the nature and importance of the find and recommend appropriate salvage, treatment, and future monitoring and mitigation.

Paleontologists who monitor excavations must be experienced in locating and salvaging fossils, and collecting necessary associated critical data. The paleontological resource monitor must be able to document the stratigraphic context of fossil discovery sites. Paleontological resource monitors must be properly equipped with tools and supplies to allow rapid removal of specimens. The monitor must be empowered to temporarily halt or redirect the excavation equipment away from fossils to be salvaged. Some lead agencies require that paleontological monitors be approved prior to performing any field work.

To reduce potential delays to excavation schedules, provision must be made in the mitigation program for additional assistants to monitor or help in removing large or abundant fossils. If many pieces of heavy equipment are in use simultaneously but at diverse locations, each location will need to be individually monitored.

Macrofossil Salvage

Many specimens recovered from excavations are readily visible to the eye and large enough to be easily recognized and removed. Upon discovery of such macrofossils, the monitor will flag the fossiliferous area for avoidance until the project paleontologist can evaluate the resource and develop plans for removal/salvage of these specimens. Some fossil specimens may be fragile and require consolidation

with archival quality media (e. g., Acryloid, Butvar, or Vinac) before moving. Others may require protection by encasing them within a plaster jacket before removal to a laboratory for later preparation and conservation. Occasionally specimens encompass all or much of a skeleton and will require moving either as a whole or in multiple blocks for later preparation. Such specimens require time to excavate and strengthen with a hardening solution before removal and the patience and understanding of the contractor to recover the specimens properly. It is thus important that contractors and developers are fully aware of the importance and fragility of fossils for their recovery to be undertaken with the optimum chances of successful extraction.

Avoidance and Site Protection

In exceptional instances the process of preconstruction assessment or construction monitoring itself may reveal a fossil occurrence of such importance that salvage or removal is unacceptable to all concerned parties. In such cases, the project design may need to be modified to avoid, protect and/or exhibit the fossil occurrence, e. g., in the floor or wall of a museum or as a basement exhibit in a mall. Under such circumstances, the site may be declared and dedicated as a protected resource of public value. Associated fossil fragments salvaged from such a site should be placed in an approved institutional repository. Federal land managers have the ability to set aside such exceptional areas providing documentation supports special management considerations.

Microfossil Salvage

Many significant vertebrate fossils (e.g., small mammal, bird, reptile, amphibian, or fish remains) are too small to be readily visible within the sedimentary matrix and are referred to as "microvertebrates". Small fossils also include non-vertebrate paleoenvironmental indicators (e.g., foraminifers, small gastropods, and plant seeds). Fine-grained sedimentary horizons (e.g., mudstones and paleosols) most often contain such fossils, which are typically recovered through a process of bulk matrix sampling followed by screen washing through 20 and/or 30 mesh screens. If indicators of potential microvertebrate fossils are found (e.g., plant debris, abundant mollusks, clay clasts, carbonate-rich paleosols, or mudstones) screening of a "test sample" (0.4 cubic yard/meter, ~600 lbs) may produce significant returns and indicate whether or not a larger sample needs to be screen washed. An adequate sample (standard sample) consists of approximately 4.0 cubic yards/meters (6,000 lbs or 2,500 kg) of matrix from each site, horizon, or paleosol. However, the uniqueness of the microvertebrate fossils recovered may justify screen washing even larger amounts. With this possibility in mind, two standard samples (~8.0 cubic yards/meters) or more as determined by the project paleontologist should be collected when the discovery is first made and set aside in case processing of a larger sample is later determined to be necessary. The developer must recognize that funding must be available to process these bulk matrix samples, thereby reducing volume to facilitate cost-effective storage of fossil specimens.

To avoid construction delays, samples of matrix may need to be removed from the project site and processed elsewhere. Chemicals (e. g., detergents, weak acids, orange oil, etc.) may be necessary to facilitate the breakdown of matrix. In some cases the concentrate will need to be further processed using heavy liquids (e. g., zinc bromide, polytungstate, or tetrabromide) to remove mineral grains and create a concentrate enriched with microvertebrate bones and teeth. The concentrate should be directly examined under a microscope to locate and remove individual microfossils.

Samples

To place fossils within a temporal context, dating of rock units may be necessary. If available, samples of volcanic ash and organic carbon should be collected for radiometric and/or thermoluminescence dating.

When appropriate, oriented samples should also be collected for paleomagnetic analysis. In addition, samples of fine-grained matrices should be collected from measured stratigraphic sections for microfossil (e. g., pollen, spores, dinoflagellates, ostracodes, diatoms, foraminifers, etc.) analyses. Other matrix samples may need to be collected and retained with the samples submitted to the repository institution for future analysis, for clast source analysis, or as witness to the source rock unit and possibly for procedures not yet envisioned. The project paleontologist should determine which of these samples should be immediately processed and which samples can be stored for later processing. Many museums will not accept such rock or sediment samples for curation and storage.

Preparation

Salvaged specimens must be prepared for identification and curation (not exhibition). This means removal of all or most of the enclosing sediment to reduce the specimen volume, increase surface area for the application of consolidants/preservatives, provide repairs and stabilization of fragile/damaged areas on a specimen, and allow identification of the fossils. Large specimens may require construction of reinforced plaster or fiberglass cradles. Removal of excess matrix from macrofossils during the preparation process will facilitate identification, reduce storage space, and reduce the cost of storage. Project paleontologists need to be aware that many museums will not accept specimens that are not fully prepared for permanent curation.

Identification and Cataloging

Specimens must be identified by competent qualified paleontological specialists to the lowest taxonomic level possible. Ideally, identification of individual specimens will be to genus and species and to skeletal element. Specimens must be cataloged and a complete list of specimens to be accessioned into the collections must be prepared for the curator of the repository institution. Batch identification and batch numbering (e. g., "mammals, 75 specimens") is unacceptable.

Analysis

Although academic research questions should dictate the field methods and types of data recorded, the overall goal of a paleontological resource mitigation program is not to conduct research but rather to discover and salvage significant fossil remains, record relevant stratigraphic and taphonomic data, and curate and permanently house the salvaged fossil remains for future study. However, before salvaged specimens are curated, either the project paleontologist or a competent qualified paleontological specialist should determine the significance and importance of the salvaged specimens and this information should be included in the final report.

Storage

Adequate curation and storage of salvaged specimens in an approved repository institution is an essential goal of the paleontological mitigation program. Adequate storage must include curation of individual specimens into the collections of a recognized, not-for-profit repository with a permanent curator, such as a museum or a university (institution). A complete set of GPS data, field notes, photographs, locality forms, and stratigraphic sections must accompany the fossil collections. Specimens must be stored in a fashion that allows retrieval of specific, individual specimens by future researchers.

Specific requirements of the designated repository must be established prior to the start of the project, field salvage work, and laboratory analysis. Adequate advance notice of funds required by the repository for curation is needed for the benefit of project funding. Costs of the project should cover the necessary curatorial supplies such as, but not limited to, trays, vials, foam, and storage cabinets or shelves to provide for the appropriate curation of the specimens.

Reporting

1) Interim report

At the close of the excavation phase of a project, an interim report should be prepared. This interim report should summarize exceptional fossil discoveries, note areas where monitoring occurred and fossils were collected, and list tasks remaining for preparation, identification, and curation of the salvaged specimens. In the interim report, the preconstruction repository agreement should be appended and any additional repository considerations and costs should be described.

2) Final report

After preparation, identification, analysis of significance, and curatorial inventory of the salvaged specimens is complete, a final report must be prepared by the project paleontologist including a summary of the field and laboratory methods, site geology and stratigraphy, faunal/floral list(s), and a brief statement of the significance and relationship of the fossils discovered to similar fossils found elsewhere The final report should emphasize the discovery of any new or rare taxa, or paleoecological or taphonomic significance. A complete set of field notes, geologic maps, stratigraphic sections, and a list of identified specimens must be included in or accompany the final report. This report should be finalized only after all aspects of the mitigation program are completed, including preparation, identification, cataloging, and curatorial inventory.

The final report (with any accompanying documents) and repository curation of specimens and samples constitute the goals of a successful paleontological resource mitigation program. Full copies of the final report should be deposited with both the lead agency and the repository institution with the request that all locality data remain confidential and not made available to the general public.

Compliance

From the beginning of the project, the lead agency should assure compliance with measures to protect fossil resources by:

- 1. requesting during initial planning phases an assessment and program for impact mitigation that is consistent with these SVP Standard Procedures;
- 2. ensuring the adequacy of the proposed mitigation measures;
- 3. acknowledging arrangements for salvaged specimens to be permanently housed in an institutional paleontological repository;
- 4. ensuring that the paleontological resource mitigation program is supervised by a qualified professional paleontologist;
- 5. ensuring that all monitoring for paleontological resources is performed by qualified paleontological resource monitors;
- 6. inspecting the monitoring program in the field periodically during project construction;
- 7. ensuring that specimens are prepared, identified, cataloged, and properly curated;
- 8. requiring an interim and final report before issuing final occupancy permits or equivalent documents; and

9. ensuring that the final report is complete and adequately describes the methods and results of the mitigation program.

The project paleontologist should be responsible for:

- 1. assessing potential impacts to paleontological resources and developing a program for impact mitigation during initial planning phases;
- 2. obtaining a repository agreement, and ensuring repository acceptance of specimens;
- 3. ensuring implementation of the mitigation measures; and
- 4. preparing the interim and final reports.

Acceptance of the final report by the lead agency signifies completion of the program of mitigation for the project. Review and approval of the final report by a qualified professional paleontologist designated by the lead agency will determine the effectiveness of the program and adequacy of the report. Inadequate performances in either area comprise noncompliance, and may result in the lead agency removing the project paleontologist from its list of qualified professional paleontological consultants.

Definitions

A QUALIFIED PROFESSIONAL PALEONTOLOGIST (Principal Investigator, Project Paleontologist) is a practicing scientist who is recognized in the paleontological community as a professional and can demonstrate familiarity and proficiency with paleontology in a stratigraphic context. A paleontological Principal Investigator shall have the equivalent of the following qualifications:

- 1. A graduate degree in paleontology or geology, and/or a publication record in peer reviewed journals; and demonstrated competence in field techniques, preparation, identification, curation, and reporting in the state or geologic province in which the project occurs. An advanced degree is less important than demonstrated competence and regional experience.
- At least two full years professional experience as assistant to a Project Paleontologist with administration and project management experience; supported by a list of projects and referral contacts.
- 3. Proficiency in recognizing fossils in the field and determining their significance.
- 4. Expertise in local geology, stratigraphy, and biostratigraphy.
- 5. Experience collecting vertebrate fossils in the field.

PALEONTOLOGICAL RESOURCE MONITORS shall have the equivalent of the following qualifications:

- BS or BA degree in geology or paleontology and one year experience monitoring in the state or geologic province of the specific project. An associate degree and/or demonstrated experience showing ability to recognize fossils in a biostratigraphic context and recover vertebrate fossils in the field may be substituted for a degree. An undergraduate degree in geology or paleontology is preferable, but is less important than documented experience performing paleontological monitoring, or
- 2. AS or AA in geology, paleontology, or biology and demonstrated two years experience collecting and salvaging fossil materials in the state or geologic province of the specific project, or
- 3. Enrollment in upper division classes pursuing a degree in the fields of geology or paleontology and two years of monitoring experience in the state or geologic province of the specific project.

4. Monitors must demonstrate proficiency in recognizing various types of fossils, in collection methods, and in other paleontological field techniques.

ASSOCIATED CRITICAL DATA includes adequate field notes, sketches of stratigraphic sections, geologic maps, and site and specimen photos. Associated critical data may also include samples of organic carbon and volcanic ash for radiometric dating, oriented samples for paleomagnetic analysis, samples for microfossil analysis, and samples for determining the sediment source.

A **PALEONTOLOGICAL REPOSITORY** is a not-for-profit museum or university approved by the lead agency and employing a permanent curator responsible for paleontological records and specimens. Such an institution assigns accession, locality, and/or catalog numbers to individual specimens that are stored and conserved to ensure their preservation under adequate security against theft, loss, damage, fire, pests, and adverse climate conditions. Specimens will be stored in a stable environment away from flammable liquids, corrosive chemicals, organic materials subject to mildew, and sources of potential water damage. Specimens must have all modifications, preparation techniques, etc. documented and linked with the specimen. The repository will also archive lists of collected specimens, and any associated field notes, maps, photographs, diagrams, or other data. The repository must have procedures for tracking specimens removed from storage for study, preparation, exhibit, or loan. The repository must make its collections of cataloged specimens available for study by qualified researchers.

ARCHAEOLOGICAL RESOURCES are human remains and items or artifacts associated with human cultures. If paleontological resources are determined to be in close stratigraphic association with human remains or human manufactured items, or if fossils can be demonstrated to be intentionally modified by humans, they are also considered archaeological resources.

SIGNIFICANT PALEONTOLOGICAL RESOURCES are fossils and fossiliferous deposits, here defined as consisting of identifiable vertebrate fossils, large or small, uncommon invertebrate, plant, and trace fossils, and other data that provide taphonomic, taxonomic, phylogenetic, paleoecologic, stratigraphic, and/or biochronologic information. Paleontological resources are considered to be older than recorded human history and/or older than middle Holocene (i. e., older than about 5,000 radiocarbon years).

A **LEAD AGENCY** is the agency responsible for addressing impacts to resources that a specific project might cause, and for ensuring compliance with approved mitigation measures.

PALEONTOLOGICAL POTENTIAL is the potential for the presence of significant paleontological resources. All sedimentary rocks, some volcanic rocks, and some low-grade metamorphic rocks have potential to yield significant paleontological resources. Paleontological potential is determined only after a field survey of a rock unit in conjunction with a review of available literature and relevant paleontological locality records.

© 2010 The Society of Vertebrate Paleontology